Hayling Island Microsimulation Modelling Reference number GB01T19D69\_MIT\_2 05/11/2019

### **MITIGATION TESTING REPORT**





### HAYLING ISLAND MICROSIMULATION MODELLING

### MITIGATION TESTING REPORT

| IDENTIFICATION TABLE |  |
|----------------------|--|
| Client/Project owner | Havant Borough Council                   |
| Project              | Hayling Island Microsimulation Modelling |
| Study                | Mitigation Testing Report                |
| Type of document     | Testing Report                           |
| Date                 | 05/11/2019                               |
| Reference number     | GB01T19D69_MIT_2                         |
| Number of pages      | 41                                       |

### APPROVAL

| Version | Name           |                     | Position   | Date       | Modifications |
|---------|----------------|---------------------|------------|------------|---------------|
|         | Author         | Lachlan<br>McIntosh | Consultant | 05/11/2019 |               |
| 1       | Checked<br>by  | Chris<br>Shaw       | Associate  | 05/11/2019 |               |
|         | Approved<br>by | Chris<br>Shaw       | Associate  | 05/11/2019 |               |



### **TABLE OF CONTENTS**

| 1.  | INTRODUCTION                      | 5  |
|-----|-----------------------------------|----|
| 2.  | REFERENCE CASES AND MODEL OUTPUTS | 5  |
| 2.1 | JOURNEY TIME ROUTES               | 6  |
| 3.  | INITIAL MODELLING                 | 7  |
| 3.1 | JOURNEY TIME RESULTS              | 8  |
| 3.2 | QUEUE LENGTH COMPARISONS          | 11 |
| 4.  | SECONDARY MODELLING               | 11 |
| 4.1 | JOURNEY TIMES                     | 15 |
| 4.2 | QUEUE LENGTH COMPARISONS          | 18 |
| 5.  | COMBINATION MODELLING             | 18 |
| 5.1 | JOURNEY TIMES                     | 18 |
| 5.2 | QUEUE LENGTH COMPARISONS          | 21 |
| 6.  | RESULTS SUMMARY                   | 21 |
| 7.  | APPENDIX                          | 22 |

| Hayling Island Microsimulation Modelling |                  |                  |
|--|------------------|------------------|
| Mitigation Testing Report                | GB01T19D69_MIT_2 |                  |
| Testing Report                           | 05/11/2019       | <b>Page</b> 3/41 |



### LIST OF FIGURES

| Figure 1. | Journey Time Routes               | 7  |
|-----------|-----------------------------------|----|
| Figure 2. | Langstone Proposed Layout         | 13 |
| Figure 3. | Northney Fold Proposed Layout     | 14 |
| Figure 4. | Northney Gyratory Proposed Layout | 15 |
|           |                                   |    |

### LIST OF TABLES

| Table 1.  | Do Minimum Journey Time Comparison for Strategic Routes in All Peak Hours | 9  |
|-----------|---|----|
| Table 2.  | M1a Journey Time Comparison for Strategic Routes in All Peak Hours        | 10 |
| Table 3.  | Do Minimum Journey Time Comparison for Strategic Routes in All Peak Hours | 16 |
| Table 4.  | M1a Journey Time Comparison for Strategic Routes in All Peak Hours        | 17 |
| Table 5.  | Do Minimum Journey Time Comparison for Strategic Routes in All Peak Hours | 19 |
| Table 6.  | M1a Journey Time Comparison for Strategic Routes in All Peak Hours        | 20 |
| Table 7.  | Initial AM Do Minimum Average Max Queue Lengths (m)                       | 22 |
| Table 8.  | Initial IP Do Minimum Average Max Queue Lengths (m)                       | 23 |
| Table 9.  | Initial PM Do Minimum Average Max Queue Lengths (m)                       | 24 |
| Table 10. | Initial AM M1a Average Max Queue Lengths (m)                              | 25 |
| Table 11. | Initial IP M1a Average Max Queue Lengths (m)                              | 26 |
| Table 12. | Initial PM M1a Average Max Queue Lengths (m)                              | 27 |
| Table 13. | Secondary AM Do Minimum Average Max Queue Lengths (m)                     | 28 |
| Table 14. | Secondary IP Do Minimum Average Max Queue Lengths (m)                     | 29 |
| Table 15. | Secondary PM Do Minimum Average Max Queue Lengths (m)                     | 30 |
| Table 16. | Secondary AM M1a Average Max Queue Lengths (m)                            | 31 |
| Table 17. | Secondary IP M1a Average Max Queue Lengths (m)                            | 32 |
| Table 18. | Secondary PM M1a Average Max Queue Lengths (m)                            | 33 |
| Table 19. | Combination AM Do Minimum Average Max Queue Lengths (m)                   | 34 |
| Table 20. | Combination IP Do Minimum Average Max Queue Lengths (m)                   | 35 |
| Table 21. | Combination PM Do Minimum Average Max Queue Lengths (m)                   | 36 |
| Table 22. | Combination AM M1a Average Max Queue Lengths (m)                          | 37 |
| Table 23. | Combination IP M1a Average Max Queue Lengths (m)                          | 38 |
| Table 24. | Combination PM M1a Average Max Queue Lengths (m)                          | 39 |

| Hayling Island Microsimulation Modelling |                  |      |
|--|------------------|------|
| Mitigation Testing Report                | GB01T19D69_MIT_2 |      |
| Tastian Demont                           | 05/11/2010       | Page |
| Testing Report                           | 05/11/2019       | 4/41 |



### 1. INTRODUCTION

SYSTRA was commissioned by Havant Borough Council (HBC) to develop a Paramics Discovery microsimulation model of Hayling Island in order to examine the impacts of HBC's Local Development Plan (LDP) proposals.

A Base model was developed for the study area, encompassing the A3023 through Hayling Island, West Lane, Sea Front and in Havant the A3023 Langstone Road/Park Road North and the interchange with the A27. Details of the model development, calibration, and validation were reported in *Hayling Island Model Development Report (SYSTRA Ref. GB01T17H90\_MDR\_5, December 2018).* 

Two forecast scenarios were developed following the 2017 Base model development. These scenarios reflect HBC's 2036 committed development and background traffic growth (2036 Baseline), and then add development associated with the allocated LDP sites (2036 Do-Minimum).

A number of mitigation packages were outlined by HBC to support the LDP developments and models of each of these packages were developed to examine the impact of these changes in the 2036 Do-Minimum Scenarios. These were reported in *Hayling Island LDP Forecasting Report January 2019 Final Draft (SYSTRA Ref. GB01T17H90\_MIT\_1, January 2019).* 

Further to the above report, additional modelling of mitigation proposals was requested. This report details the additional modelling of these proposals as well as a preferred combination of schemes.

### 2. **REFERENCE CASES AND MODEL OUTPUTS**

Two reference cases were used for the initial mitigation testing undertaken:

- 2036 Do Minimum
- 2036 M1a

The 2036 Do Minimum was consistent with that developed during the original forecasting and testing, and as detailed in the forecasting report.

The 2036 M1a network adds the "friction reducing measures" from mitigation package M1 as detailed in the forecasting report. This includes bus laybys at a number of locations, and the addition of right turn filters at a number of junctions on the A3023.

These two networks were used as the reference cases for comparison of the initial options tested.

| Hayling Island Microsimulation Modelling |                  |      |
|--|------------------|------|
| Mitigation Testing Report                | GB01T19D69_MIT_2 |      |
| Testian Devient                          | 05/11/2010       | Page |
| lesting Report                           | 05/11/2019       | 5/41 |



Ten model runs for each time period were carried out for each reference case and test network and compared to see the impact the additional network modifications had on the strategic journey times and queuing.

### 2.1 Journey Time Routes

Seven journey time route sections were coded into the models, and are as follows:

- Route 1: Beachlands Roundabout to Manor Rd (Brights Lane), northbound and southbound
- Route 2: Sea Front/Sea Grove Avenue to St. Mary's Rd, northbound and southbound
- Route 3: A3023/West Lane to Tech Park, northbound and southbound
- Route 4: Church Road (Kings Road) to A3023 West Lane
- Route 5: Manor Road (Brights Lane) to A3023 West Lane
- Route 6: West Lane (Brights Lane) to A3023 West Lane
- Route X: Langstone Rd (Technology Park) to New Rd Roundabout
- •

These seven sections were then combined into various configurations to provide longer, strategic journey time routes for comparison, stretching along the whole island. The aggregated strategic routes define three main routes heading north/south through Hayling include:

- Strategic Route 1 : Sea Front/Sea Grove Avenue to Mill Rythe to Stoke to Langstone to New Rd Roundabout
- Strategic Route 2 : Beachlands Roundabout to Mill Rythe to Stoke to Langstone to New Rd Roundabout
- Strategic Route 3 : West Lane/Brights Lane to Stoke to Langstone to New Rd Roundabout.

The journey time routes are shown in Figure 1.

| Hayling Island Microsimulation Modelling |                  |      |
|--|------------------|------|
| Mitigation Testing Report                | GB01T19D69_MIT_2 |      |
| Tashing Depart                           | 05/11/2010       | Page |
| Testing Report                           | 05/11/2019       | 6/41 |

# **SYST(A**



Figure 1. Journey Time Routes

### 3. INITIAL MODELLING

During the initial phase of the mitigation modelling HBC requested that the two reference cases, Do Min and M1a should each be modelled with two separate infrastructure improvements. These were the Mill Rythe signals, a layout replacing the Havent Rd / Church Rd / Manor Road Roundabout with a signalised junction and West Lane signals, an adjustment to the road layout at West Lane / Havant Rd with the addition of signals. These

| Hayling Island Microsimulation Modelling |                  |                  |
|--|------------------|------------------|
| Mitigation Testing Report                | GB01T19D69_MIT_2 |                  |
| Testing Report                           | 05/11/2019       | <b>Page</b> 7/41 |



schemes were both included as part of the mitigation packages examined as part of the previous testing programme. Therefore the initial modelling consisted of six models:

- Do Minimum ('base')
- Do Minimum + Mill Rythe
- Do Minimum + West Lane
- M1a ('base')
- M1a + Mill Rythe
- M1a + West Lane

The journey time results and queue lengths for all of the six models are presented below.

### **3.1** Journey Time Results

The Journey times observed in the peak hours of each period are found in Table 1 and Table 2.

| Hayling Island Microsimulation Modelling |                  |                  |
|--|------------------|------------------|
| Mitigation Testing Report                | GB01T19D69_MIT_2 |                  |
| Testing Report                           | 05/11/2019       | <b>Page</b> 8/41 |



| 08:00 - 09:00           |            | Do Minimum | Do Minimum |
|-------------------------|------------|------------|------------|
| Journey Times (mm:ss)   | Do Minimum | Mill       | West       |
| Description             |            |            |            |
| Strategic Route 1X NB   | 18:36      | 20:58      | 18:53      |
| Strategic Route 1X SB   | 18:06      | 19:36      | 17:25      |
| Strategic Route 2X NB   | 20:54      | 21:08      | 20:06      |
| Strategic Route 2X SB   | 17:44      | 18:58      | 17:06      |
| Strategic Route 3X NB   | 16:14      | 18:44      | 15:43      |
| Strategic Route 3X SB   | 15:06      | 15:28      | 14:21      |
|                         |            |            |            |
| 12:00 - 13:00           |            |            |            |
| Journey Times (mm:ss)   |            | Do Minimum | Do Minimum |
| sourcey miles (milliss) | Do Minimum | Mill       | West       |
| Description             |            |            |            |
| Strategic Route 1X NB   | 13:54      | 14:28      | 14:09      |
| Strategic Route 1X SB   | 13:19      | 15:05      | 13:20      |
| Strategic Route 2X NB   | 13:49      | 14:20      | 14:04      |
| Strategic Route 2X SB   | 13:11      | 14:47      | 13:15      |
| Strategic Route 3X NB   | 10:45      | 11:01      | 11:34      |
| Strategic Route 3X SB   | 09:59      | 10:59      | 10:37      |
| 17:00 - 18:00           |            |            |            |
|                         |            | Do Minimum | Do Minimum |
| Journey Times (mm:ss)   | Do Minimum | Mill       | West       |
| Description             |            |            |            |
| Strategic Route 1X NB   | 15:27      | 16:48      | 15:28      |
| Strategic Route 1X SB   | 16:52      | 17:43      | 16:51      |
| Strategic Route 2X NB   | 15:17      | 16:15      | 15:19      |
| Strategic Route 2X SB   | 16:44      | 17:26      | 16:43      |
| Strategic Route 3X NB   | 12:12      | 12:57      | 12:40      |
| Strategic Route 3X SB   | 13:33      | 13:31      | 14:17      |

Table 1. Do Minimum Journey Time Comparison for Strategic Routes in All Peak Hours

| Hayling Island Microsimulation Modelling |                  |      |
|--|------------------|------|
| Mitigation Testing Report                | GB01T19D69_MIT_2 |      |
| Tashina Danash                           | 05/11/2010       | Page |
| Testing Report                           | 05/11/2019       | 9/41 |



Table 2. M1a Journey Time Comparison for Strategic Routes in All Peak Hours

| 08:00 - 09:00         |       |          |          |
|-----------------------|-------|----------|----------|
| Journey Times (mm:ss) | M1a   | M1a Mill | M1a West |
| Description           |       |          |          |
| Strategic Route 1X NB | 17:02 | 16:44    | 17:09    |
| Strategic Route 1X SB | 13:22 | 14:42    | 13:08    |
| Strategic Route 2X NB | 18:23 | 16:33    | 18:41    |
| Strategic Route 2X SB | 12:57 | 13:58    | 12:42    |
| Strategic Route 3X NB | 14:13 | 14:00    | 14:04    |
| Strategic Route 3X SB | 10:17 | 10:30    | 10:14    |
|                       |       |          |          |
| 12:00 - 13:00         |       |          |          |
| Journey Times (mm:ss) | M1a   | M1a Mill | M1a West |
| Description           |       |          |          |
| Strategic Route 1X NB | 13:18 | 13:39    | 13:23    |
| Strategic Route 1X SB | 13:12 | 13:47    | 13:09    |
| Strategic Route 2X NB | 13:09 | 13:18    | 13:15    |
| Strategic Route 2X SB | 12:55 | 13:22    | 12:57    |
| Strategic Route 3X NB | 10:15 | 10:15    | 10:45    |
| Strategic Route 3X SB | 09:57 | 09:54    | 10:34    |
|                       |       |          |          |
| 17:00 - 18:00         |       |          |          |
| Journey Times (mm:ss) | M1a   | M1a Mill | M1a West |
| Description           |       |          |          |
| Strategic Route 1X NB | 14:23 | 15:11    | 14:33    |
| Strategic Route 1X SB | 15:21 | 15:46    | 15:10    |
| Strategic Route 2X NB | 14:11 | 14:26    | 14:20    |
| Strategic Route 2X SB | 15:06 | 15:21    | 14:58    |
| Strategic Route 3X NB | 11:15 | 11:22    | 11:45    |
| Strategic Route 3X SB | 12:06 | 11:45    | 12:47    |

As would be expected, given the mitigation measures introduced, the M1a 'base' preforms better than the Do Minimum 'base' with large reductions in journey times in both the AM and PM peak hours across all paths.

The Journey Times show that the Mill Rythe work package applied to the Do Minimum does very little to help journey times. Across all periods the majority of the Do Minimum Strategic routes increase in time with the Mill Rythe signals in place. In comparison, the introduction of the West lane signals more often introduces a benefit compared to the standalone Do Minimum although the difference in time between the two is much narrower and almost the same in the IP period. For example, looking at the Do Minimum Mill Rythe model we can see a dis-benefit to both the 1X and 2X routes as the signals add congestion to all of the arms, whereas we are more likely to see benefit in the West Lane

| Hayling Island Microsimulation Modelling |                  |       |
|--|------------------|-------|
| Mitigation Testing Report                | GB01T19D69_MIT_2 |       |
|  | 05/44/2040       | Page  |
| Testing Report                           | 05/11/2019       | 10/41 |



model. The un-opposed SB A3023 traffic sees the benefit of not being held up by right turners and the NB traffic (Route 3X) also sees a benefit now that traffic does not have to give way to the major movement on West Lane.

In the M1a Models, the AM period is either similar to the 'base' M1a or quicker with both the Mill Rythe and West Lane schemes in place. Notably, journey times on route 2X northbound sees a journey time improvement of around 2 minutes with the Mill Rythe signals in place, as a result of the reduction of delays on Church Road introduced by the signals. The IP peak shows again that the introduction of signals is more likely to slow down traffic at times when there is not enough demand to warrant signals, this affects both Route 1X/Route 2X (Mill Rythe) and Route 3X (West Lane) . In the vast majority of the routes in the PM, journey times become marginally slower.

### 3.2 Queue Length Comparisons

Given the size of the queue length comparison tables, these are provided in the appendix. The tables show the average maximum length of a queue at each arm of significant junctions.

The Queue length comparisons broadly reflect the journey time comparisons.

Looking at both the Do Minimum and M1a, the queues show queueing impacts are as would be expected from the proposed works. At the Mill Rythe junction (Junction 6A) we see larger queues on all arms across all periods in the Do Minimum and similarly in the M1a with the exception of Manor Rd (in M1a). Although the queueing is larger it is much more equal across the three arms, this comparably benefits the Church Rd arm. These results show that a large amount of traffic is being held at the signals but then being completely released on green, hence why there is a relatively large amount of queueing but the journey times of both models remain similar to their bases. However the new signals and road layout at the West Lane / A3023 (Junction 2A) causes much less queueing on the SB arm, now that this is separated from the right-turners heading to West Lane. The West Lane arm sees no change in queueing whereas now that the NB traffic is opposed by signals, there is a much greater amount of congestion. This is consistent through all periods.

### 4. SECONDARY MODELLING

After a pause in work, in which HBC reflected on the initial results, further tests and scenarios were requested. These included;

- Do Min Langstone; provides additional lane capacity heading southbound on Langstone Rd between the Technology Park and Southbrook Rd, See Figure 2.
- M1a Langstone; same as above applied to the M1a model
- M1a Northney Fold; adjustment of the Havant Rd / Northney Rd Junction to allow right turners to stack. See Figure 3.

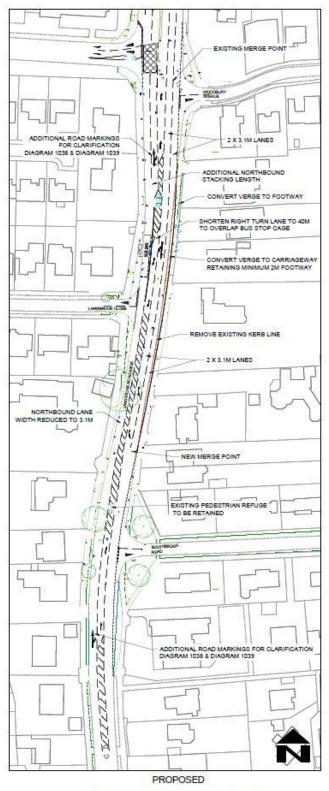
| Hayling Island Microsimulation Modelling |                  |       |
|--|------------------|-------|
| Mitigation Testing Report                | GB01T19D69_MIT_2 |       |
|  | 05/44/2040       | Page  |
| Testing Report                           | 05/11/2019       | 11/41 |



- M1a Northney Gyratory; a gyratory around the Petrol Station at the junction of Havant Rd / Northney Rd. See Figure 4.
- M1a Northney Sigs; adding signals to the Havant Rd / Northney Rd Junction while maintaining the current layout, consistent with those included in package M2 tested previously.
- M1a Technology Park; adding a signalised junction(s) at the Technology Park and Woodbury Ave consistent with those included in package M1 tested previously.

| Hayling Island Microsimulation Modelling |                  |                   |
|--|------------------|-------------------|
| Mitigation Testing Report                | GB01T19D69_MIT_2 |                   |
| Testing Report                           | 05/11/2019       | <b>Page</b> 12/41 |





THE PROPOSED WORKS EXTENDS THE LENGTH OF TWO-LANE CARRIAGEWAY BY 170M



 Hayling Island Microsimulation Modelling

 Mitigation Testing Report

 GB01T19D69\_MIT\_2

 Testing Report

 05/11/2019

**Page** 13/41

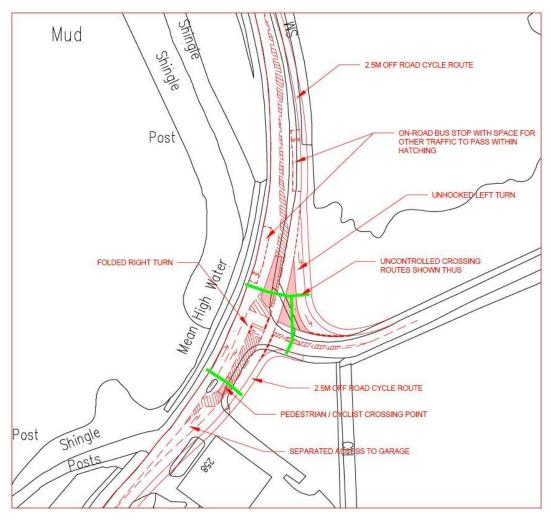


Figure 3. Northney Fold Proposed Layout

| Hayling Island Microsimulation Modelling |                  |       |
|--|------------------|-------|
| Mitigation Testing Report                | GB01T19D69_MIT_2 |       |
| Tashina Danash                           | 05/11/2010       | Page  |
| Testing Report                           | 05/11/2019       | 14/41 |



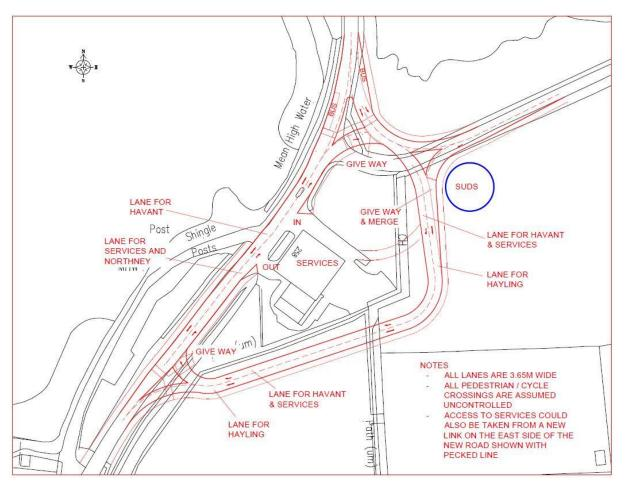


Figure 4. Northney Gyratory Proposed Layout

The journey time results and queue lengths for all of the six models are presented below.

### 4.1 Journey Times

The Journey times observed in the peak hours of each period are found in Table 3 and Table 4.

| Hayling Island Microsimulation Modelling |                  |       |
|--|------------------|-------|
| Mitigation Testing Report                | GB01T19D69_MIT_2 |       |
|  |                  | Page  |
| Testing Report                           | 05/11/2019       | 15/41 |



| 08:00 - 09:00         |            |            |
|-----------------------|------------|------------|
| Journey Times (mm:ss) |            | Do Minimum |
| Journey Times (Times) | Do Minimum | Langstone  |
| Description           |            |            |
| Strategic Route 1X NB | 18:36      | 17:39      |
| Strategic Route 1X SB | 18:06      | 16:39      |
| Strategic Route 2X NB | 20:54      | 19:20      |
| Strategic Route 2X SB | 17:44      | 16:17      |
| Strategic Route 3X NB | 16:14      | 15:10      |
| Strategic Route 3X SB | 15:06      | 13:33      |
| 12.00 12.00           |            |            |
| 12:00 - 13:00         |            | Do Minimum |
| Journey Times (mm:ss) | Do Minimum | Langstone  |
| Description           | Dominian   | Langstone  |
| Strategic Route 1X NB | 13:54      | 13:46      |
| Strategic Route 1X SB | 13:19      | 13:17      |
| Strategic Route 2X NB | 13:49      | 13:41      |
| Strategic Route 2X SB | 13:11      | 13:08      |
| Strategic Route 3X NB | 10:45      | 10:42      |
| Strategic Route 3X SB | 09:59      | 09:57      |
|                       |            |            |
| 17:00 - 18:00         |            |            |
| Journey Times (mm:ss) |            | Do Minimum |
|                       | Do Minimum | Langstone  |
| Description           | 45.07      | 45.40      |
| Strategic Route 1X NB | 15:27      | 15:18      |
| Strategic Route 1X SB | 16:52      | 16:55      |
| Strategic Route 2X NB | 15:17      | 15:10      |
| Strategic Route 2X SB | 16:44      | 16:45      |
| Strategic Route 3X NB | 12:12      | 12:04      |
| Strategic Route 3X SB | 13:33      | 13:37      |

#### Table 3. Do Minimum Journey Time Comparison for Strategic Routes in All Peak Hours

| Hayling Isla | and Microsimulatior | Modelling |
|--------------|---------------------|-----------|
|              |                     |           |

GB01T19D69\_MIT\_2



#### Table 4. M1a Journey Time Comparison for Strategic Routes in All Peak Hours

| Journey Times (mm:ss) | M1a   | M1a Langstone | M1a NorthFold | M1a<br>NorthGyratory | M1a<br>NorthSignals | M1a<br>Technology<br>Park |
|-----------------------|-------|---------------|---------------|----------------------|---------------------|---------------------------|
| Description           | WI10  |               |               | Northeyratory        | Northolghuis        | T UIK                     |
| Strategic Route 1X NB | 17:02 | 16:04         | 16:02         | 16:18                | 20:01               | 18:42                     |
| Strategic Route 1X SB | 13:22 | 13:19         | 13:10         | 13:43                | 13:44               | 13:30                     |
| Strategic Route 2X NB | 18:23 | 17:29         | 17:11         | 17:42                | 21:29               | 19:59                     |
| Strategic Route 2X SB | 12:57 | 12:54         | 12:46         | 13:20                | 13:21               | 13:02                     |
| Strategic Route 3X NB | 14:13 | 13:17         | 13:09         | 13:33                | 17:33               | 15:50                     |
| Strategic Route 3X SB | 10:17 | 10:12         | 10:05         | 10:39                | 10:47               | 10:23                     |
| 12:00 - 13:00         |       |               |               |                      |                     |                           |
|                       |       |               |               |                      |                     | M1a                       |
| Journey Times (mm:ss) |       |               |               | M1a                  | M1a                 | Technology                |
|                       | M1a   | W1a Langstone | M1a NorthFold | NorthGyratory        | NorthSignals        | Park                      |
| Description           |       |               |               |                      |                     |                           |
| Strategic Route 1X NB | 13:18 | 13:15         | 13:15         | 13:16                | 13:29               | 13:34                     |
| Strategic Route 1X SB | 13:12 | 13:06         | 12:56         | 13:12                | 13:17               | 13:11                     |
| Strategic Route 2X NB | 13:09 | 13:08         | 13:09         | 13:10                | 13:22               | 13:27                     |
| Strategic Route 2X SB | 12:55 | 12:52         | 12:40         | 12:57                | 13:04               | 12:58                     |
| Strategic Route 3X NB | 10:15 | 10:14         | 10:15         | 10:16                | 10:28               | 10:33                     |
| Strategic Route 3X SB | 09:57 | 09:51         | 09:45         | 10:02                | 10:05               | 09:57                     |
| 17:00 - 18:00         |       |               |               |                      |                     |                           |
|                       |       |               |               |                      |                     | M1a                       |
| Journey Times (mm:ss) |       |               |               | M1a                  | M1a                 | Technology                |
|                       | M1a   | M1a Langstone | M1a NorthFold | NorthGyratory        | NorthSignals        | Park                      |
| Description           |       |               |               |                      |                     |                           |
| Strategic Route 1X NB | 14:23 | 14:23         | 14:32         | 14:23                | 15:14               | 14:50                     |
| Strategic Route 1X SB | 15:21 | 15:04         | 14:39         | 14:57                | 15:25               | 15:00                     |
| Strategic Route 2X NB | 14:11 | 14:12         | 14:22         | 14:13                | 15:05               | 14:39                     |
| Strategic Route 2X SB | 15:06 | 14:50         | 14:24         | 14:42                | 15:09               | 14:47                     |
| Strategic Route 3X NB | 11:15 | 11:16         | 11:26         | 11:17                | 12:04               | 11:42                     |
| Strategic Route 3X SB | 12:06 | 11:48         | 11:21         | 11:40                | 12:08               | 11:44                     |

The journey times show that the Langstone scheme within the Do Minimum provides reduced journey times in the southbound direction as would be expected but also in the northbound direction. The increase in capacity heading southbound means SB traffic is less likely to be held up behind right turners heading to the Technology Park, hence blocks back less significantly to the A27 roundabout.

The M1a packages improve journey times to the greatest extent in the Langstone, Northney Fold and Northney Gyratory models. The Northney fold provides more capacity for right-turners to wait so does not as significantly impede NB traffic heading off the island thus leading to a journey time improvement. The Gyratory performs similarly to the Northney Fold although some journey times are increased with this option in place due to the extra distance travelled. The signals at the Technology park signals tend to slow the

| Hayling Island Microsimulation Modelling |                  |       |
|--|------------------|-------|
| Mitigation Testing Report                | GB01T19D69_MIT_2 |       |
|  | 05/11/2010       | Page  |
| Testing Report                           | 05/11/2019       | 17/41 |



journey times in the AM and IP in both directions while providing some benefit to SB traffic in the PM.

### 4.2 Queue Length Comparisons

Given the size of the queue length comparison tables these are provided in the appendix. The tables show the average maximum length of a queue at each arm of specific/important junctions.

The queueing in the Do Min Langstone model echoes what is seen in the journey times with less queueing northbound in the AM and less queueing southbound in the PM (Junction 3A).

The M1a models also shows queueing consistent with the journey times and what would be expected considering the nature of the schemes. The Langstone model shows more favourable queues in the PM period and indifferent queues in the AM and IP. Of the three Northney models. the folded turn and the Gyratory reduce queuing. The folded turn reduces NB traffic in all periods as well as traffic from Northney Rd all be it to a lesser extent (Junction 1A). The Gyratory improves queueing for all arms but especially for the NB traffic which no longer has to wait behind right-turners. The introduction of signals at the Northney junction creates a lot more queueing across all periods and arms. Finally the proposed signals at the Technology Park (Junction 3A) has a similar effect as the signals do at Northney Rd, in which the traffic is being held back when it potentially could be making the movement, ultimately adding to the queuing.

### 5. COMBINATION MODELLING

After reflection on the initial and secondary model tests, HBC decided to put forward two combination models. These two models combine the three best/most viable work packages applied to the Do Min and M1a scenarios. These were;

- Do Min + West Lane + Northney Fold + Langstone
- M1a + West Lane + Northney Fold + Langstone

The advantages of the West Lane option were discovered in the initial testing and the Northney Fold and Langstone options were the most viable in the secondary modelling. The journey time results and queue lengths for all four models are presented below.

### 5.1 Journey Times

The Journey times observed in the peak hours of each period are found in Table 5 and Table 6.

| Hayling Island Microsimulation Modelling |                  |       |
|--|------------------|-------|
| Mitigation Testing Report                | GB01T19D69_MIT_2 |       |
|  | 05/44/2040       | Page  |
| Testing Report                           | 05/11/2019       | 18/41 |



Table 5. Do Minimum Journey Time Comparison for Strategic Routes in All Peak Hours

| 08:00 - 09:00         |            |                                   |
|-----------------------|------------|-----------------------------------|
| Journey Times (mm:ss) | Do Minimum | Do Minimum<br>West+Fold+Langstone |
| Description           |            |                                   |
| Strategic Route 1X NB | 18:36      | 17:35                             |
| Strategic Route 1X SB | 18:06      | 15:51                             |
| Strategic Route 2X NB | 20:54      | 19:01                             |
| Strategic Route 2X SB | 17:44      | 15:32                             |
| Strategic Route 3X NB | 16:14      | 14:25                             |
| Strategic Route 3X SB | 15:06      | 12:50                             |
| 12:00 - 13:00         |            |                                   |
|                       |            | Do Minimum                        |
| Journey Times (mm:ss) | Do Minimum | West+Fold+Langstone               |
| Description           |            |                                   |
| Strategic Route 1X NB | 13:54      | 13:51                             |
| Strategic Route 1X SB | 13:19      | 13:01                             |
| Strategic Route 2X NB | 13:49      | 13:47                             |
| Strategic Route 2X SB | 13:11      | 12:54                             |
| Strategic Route 3X NB | 10:45      | 11:13                             |
| Strategic Route 3X SB | 09:59      | 10:21                             |
| 17:00 - 18:00         |            |                                   |
| Journey Times (mm:ss) |            | Do Minimum                        |
| Description           | Do Minimum | West+Fold+Langstone               |
| Strategic Route 1X NB | 15:27      | 15:17                             |
| Strategic Route 1X SB | 16:52      | 16:33                             |
| Strategic Route 2X NB | 15:17      | 15:08                             |
| Strategic Route 2X SB | 16:44      | 16:25                             |
| Strategic Route 3X NB | 12:12      | 12:27                             |
| Strategic Route 3X SB | 13:33      | 14:02                             |

 Hayling Island Microsimulation Modelling
 GB01T19D69\_MIT\_2

 Mitigation Testing Report
 05/11/2019
 Page

 19/41

| 08:00 - 09:00         |       |                     |
|-----------------------|-------|---------------------|
| Journey Times (mm:ss) |       | M1a                 |
|                       | M1a   | West+Fold+Langstone |
| Description           |       | Ū                   |
| Strategic Route 1X NB | 17:02 | 16:23               |
| Strategic Route 1X SB | 13:22 | 13:02               |
| Strategic Route 2X NB | 18:23 | 17:42               |
| Strategic Route 2X SB | 12:57 | 12:38               |
| Strategic Route 3X NB | 14:13 | 13:17               |
| Strategic Route 3X SB | 10:17 | 10:13               |
| 12:00 - 13:00         |       |                     |
|                       |       |                     |
| Journey Times (mm:ss) |       | M1a                 |
|                       | M1a   | West+Fold+Langstone |
| Description           |       |                     |
| Strategic Route 1X NB | 13:18 | 13:17               |
| Strategic Route 1X SB | 13:12 | 12:57               |
| Strategic Route 2X NB | 13:09 | 13:09               |
| Strategic Route 2X SB | 12:55 | 12:42               |
| Strategic Route 3X NB | 10:15 | 10:41               |
| Strategic Route 3X SB | 09:57 | 10:32               |
| 17:00 - 18:00         |       |                     |
| Journey Times (mm:ss) |       | M1a                 |
|                       | M1a   | West+Fold+Langstone |
| Description           |       |                     |
| Strategic Route 1X NB | 14:23 | 14:25               |
| Strategic Route 1X SB | 15:21 | 14:40               |
| Strategic Route 2X NB | 14:11 | 14:13               |
| Strategic Route 2X SB | 15:06 | 14:26               |
| Strategic Route 3X NB | 11:15 | 11:43               |
| Strategic Route 3X SB | 12:06 | 12:07               |

 Table 6.
 M1a Journey Time Comparison for Strategic Routes in All Peak Hours

The journey times show that the options in both the Do Minimum and the M1a improve the journey times across most of the routes in all of the periods. The IP period shows the smallest change and it could be said that the work packages have little to no effect during this time, as the congestion issues are not significant. The only route that seems to be negatively affected by the options, in the IP and PM, is the strategic 3X route (10:15/10:41 IP 11:15/11:43 PM). This is a result of the West Lane signals giving precedence to vehicles travelling along the A3023 as opposed to vehicles joining from West Lane. The journey time increases as vehicles have to wait on lights as opposed to just giving way. The combination of the folded turn at Northney and Langstone improvement works provide consistently improved journey times for NB traffic in the AM peak.

| Hayling Island Microsimulation Modelling |                  |       |
|--|------------------|-------|
| Mitigation Testing Report                | GB01T19D69_MIT_2 |       |
| Tasking Depart                           | 05/11/2010       | Page  |
| Testing Report                           | 05/11/2019       | 20/41 |



### 5.2 Queue Length Comparisons

Given the size of the queue length comparison tables these are provided in the appendix. The tables show the average maximum length of a queue at each arm of specific/important junctions.

The Queue length comparisons follow similar to what was found in the initial and secondary testing, where there is general reduction in the queueing that depends the direction of flow. The significant junctions (1A, 2A, 3A) mostly get better with the IP period receiving the least benefit, as discussed above.

### 6. **RESULTS SUMMARY**

The M1a friction measures bring significant benefit to the strategic journey times when compared to Do Minimum scenario, most significantly in the AM and PM periods. Introducing further schemes on top of these improvements can generate further improvement in strategic journey times, as well as localised queueing benefits.

The West Lane, Northney Folded turn and Langstone improvements were tested individually against both the Do Minimum and M1a networks, along with other options, and shown generally to provide, individually, benefit in terms of strategic journey times and localised queueing. As a result these options were combined into one package, both with and without the M1a friction measures, and their combined impacts examined.

The results of this combined testing show that both with and without the M1a measures, this combined package provides strategic journey time impacts in the AM and PM periods, while also addressing localised queuing issues at both Northney and West Lane. The overall impact of the package in terms of strategic journey times is less when compared against the M1a network, as the introduction of the friction measures themselves provide significant benefit, and thus less scope to provide improvement.

The combined package when combined with the M1a measures provides significant strategic journey time improvements when compared to the Do Minimum network, as well as introducing localised queueing benefits to side arms at the West Lane and Northney junctions.

| Hayling Island Microsimulation Modelling |                  |       |
|--|------------------|-------|
| Mitigation Testing Report                | GB01T19D69_MIT_2 |       |
|  | 05/11/2010       | Page  |
| Testing Report                           | 05/11/2019       | 21/41 |

### 7. APPENDIX

#### Table 7. Initial AM Do Minimum Average Max Queue Lengths (m)

|                                       | AM Period   | ••••     |            |            |
|---------------------------------------|---|----------|------------|------------|
|                                       | Movement  | DoMin    | DoMin_Mill | DoMin_West |
| Jct 1 - B2199 Petersfield Road        | B2199 Petersfield Road at Park Road North Roundabout          | 176      | 177        | 176        |
| Jct 1 - Elmleigh Road                 | Elmleigh Road at Park Road North Roundabout                   | 145      | 136        | 63         |
| Jct 1 - Park Road North               | Park Road North at Park Road North Roundabout                 | 69       | 55         | 62         |
| Jct 1 - New Road                      | New Road at Park Road North Roundabout                        | 158      | 158        | 158        |
| Jct 2 - B2149 Park Road (North)       | B2149 Park Road (North) at Park Road North/Elm Lane           | 352      | 344        | 134        |
| Jct 2 - Elm Lane                      | Elm Lane at Park Road North/Elm Lane                          | 219      | 217        | 217        |
| Jct 2 - B2149 Park Road (South)       | B2149 Park Road (South) at Park Road North/Elm Lane           | 163      | 153        | 177        |
| Jct 2 - Park Way                      | Park Way at Park Road North/Elm Lane                          | 137      | 138        | 135        |
| Jct 3 - B2149 Park Road South (North) | B2149 Park Road South (North) at Park Road South/ Solent Road | 373      | 349        | 116        |
| Jct 3 - B2149 Park Road South (South) | B2149 Park Road South (South) at Park Road South/ Solent Road | 178      | 214        | 171        |
| Jct 3 - Solent                        | Solent at Park Road South/ Solent Road                        | 212      | 212        | 149        |
| Jct 4 - B2149 Park Road South         | B2149 Park Road South at Havant Bypass                        | 239      | 224        | 109        |
| Jct 4 - A27 Havant Bypass (East)      | A27 Havant Bypass (East) at Havant Bypass                     | 224      | 286        | 85         |
| Jct 4 - A3023 Langstone Road          | A3023 Langstone Road at Havant Bypass                         | 178      | 171        | 68         |
| Jct 4 - A27 Havant Bypass (West)      | A27 Havant Bypass (West) at Havant Bypass                     | 483      | 463        | 99         |
| Jct 5 - Sea Grove Avenue (North)      | Sea Grove Avenue (North) at Sea Grove Avenue/Selsmore Road    |          |            | -          |
| Jct 5 - Selsmore Road                 | Selsmore Road at Sea Grove Avenue/Selsmore Road               | 64       | 64         | 66         |
| Jct 5 - Sea Grove Avenue (South)      | Sea Grove Avenue (South) at Sea Grove Avenue/Selsmore Road    | 4        | 3          | 4          |
| Jct 7 - Newton Ln                     | Newton Ln at Manor Road/Newton Lane                           | 4        |            | 4<br>15    |
|                                       |   |          |            |            |
| Jct 7 - north                         | north at Manor Road/Newton Lane                               | 29<br>36 | 26<br>22   | 7<br>52    |
| Jct 7 - south                         | south at Manor Road/Newton Lane                               |          |            |            |
| Jct 13 - beachlands west              | beachlands west at Beechlands Roundabout                      | 6        | 9<br>5     | 5          |
| Jct 13 - beachlands south             | beachlands south at Beechlands Roundabout                     | 2        |            | 3          |
| Jct 13 - beachlands east              | beachlands east at Beechlands Roundabout                      | 8        | 4          | 6          |
| Jct 13 - beachlands north             | beachlands north at Beechlands Roundabout                     | 4        | 3          | 4          |
| Jct 15 - north                        | north at Manor Road/St Mary's Road                            | 4        | 4          | -          |
| Jct 15 - south                        | south at Manor Road/St Mary's Road                            | 2        | 8          | 7          |
| Jct 15 - St Marys                     | St Marys at Manor Road/St Mary's Road                         | 7        | 10         | 7          |
| Jct 16 - north                        | north at Manor Road/Station Road                              | 56       | 79         | 51         |
| Jct 16 - Station                      | Station at Manor Road/Station Road                            | 30       | 26         | 19         |
| Jct 16 - south                        | south at Manor Road/Station Road                              | -        | -          | -          |
| Jct 18 - Tournerbury                  | Tournerbury at Church Road/St Mary's Road                     | 10       | 7          | 7          |
| Jct 18 - north                        | north at Church Road/St Mary's Road                           | 19       | 2          | 27         |
| Jct 18 - St Marys                     | St Marys at Church Road/St Mary's Road                        | 17       | 17         | 18         |
| Jct 18 - south                        | south at Church Road/St Mary's Road                           | 2        | 3          | 1          |
| Jct 19 - Cherrywood                   | Cherrywood at Elm Grove/Cherrywood Gardens                    | 16       | 15         | 17         |
| Jct 19 - north                        | north at Elm Grove/Cherrywood Gardens                         | 27       | 29         | 56         |
| Jct 19 - south                        | south at Elm Grove/Cherrywood Gardens                         | 72       | 72         | 114        |
| Jct 1A - north                        | north at Northney Junction                                    | 120      | 111        | 108        |
| Jct 1A - south                        | south at Northney Junction                                    | 277      | 284        | 271        |
| Jct 1A - Northney Rd                  | Northney Rd at Northney Junction                              | 171      | 168        | 161        |
| Jct 2A - south                        | south at A3023/West Lane                                      | 238      | 232        | 146        |
| Jct 2A - north                        | north at A3023/West Lane                                      | 264      | 276        | 27         |
| Jct 2A - West Ln                      | West Ln at A3023/West Lane                                    | 105      | 128        | 57         |
| Jct 3A - tech park                    | tech park at Tech Park/Woodbury Road                          | 39       | 35         | 22         |
| Jct 3A - north                        | north at Tech Park/Woodbury Road                              | 105      | 73         | 96         |
| Jct 3A - south                        | south at Tech Park/Woodbury Road                              | 168      | 153        | 3          |
| Jct 4A - south                        | south at A3023/ Yew Tree Road                                 | 189      | 175        | 96         |
| Jct 4A - north                        | north at A3023/ Yew Tree Road                                 | -        | -          | -          |
| Jct 4A - Yew Tree                     | Yew Tree at A3023/ Yew Tree Road                              | 6        | 11         | 7          |
| Jct 5A - Copse Ln                     | Copse Ln at A3023/Copse Lane                                  | 11       | 12         | 7          |
| Jct 5A - south                        | south at A3023/Copse Lane                                     | 90       | 95         | 55         |
| Jct 5A - north                        | north at A3023/Copse Lane                                     | 42       | 56         | 10         |
| Jct 6A - Church Rd                    | Church Rd at Mill Rythe Roundabout                            | 108      | 239        | 10         |
| Jct 6A - Manor Rd                     | Manor Rd at Mill Rythe Roundabout                             | 368      | 193        | 256        |
| Jct 6A - Havant Rd                    | Havant Rd at Mill Rythe Roundabout                            | 308      | 193        | 46         |
| JULUM - Havalli NU                    | ומימות הע מו ויוווו הצנוופ הטעוועמטטענ                        | 54       | 1/2        | 40         |

Hayling Island Microsimulation Modelling

| Mitigation Testing Report | GB01T19D |
|---------------------------|----------|
|                           |          |

GB01T19D69\_MIT\_2

05/11/2019

#### Table 8. Initial IP Do Minimum Average Max Queue Lengths (m)

|                                       | IP Period   | <u> </u>  |            |            |
|---------------------------------------|---|-----------|------------|------------|
|                                       | Movement  | DoMin     | DoMin_Mill | DoMin_West |
| Jct 1 - B2199 Petersfield Road        | B2199 Petersfield Road at Park Road North Roundabout          | 176       | 176        | 176        |
| Jct 1 - Elmleigh Road                 | Elmleigh Road at Park Road North Roundabout                   | 187       | 188        | 187        |
| Jct 1 - Park Road North               | Park Road North at Park Road North Roundabout                 | 89        | 75         | 90         |
| Jct 1 - New Road                      | New Road at Park Road North Roundabout                        | 138       | 142        | 139        |
| Jct 2 - B2149 Park Road (North)       | B2149 Park Road (North) at Park Road North/Elm Lane           | 192       | 351        | 192        |
| Jct 2 - Elm Lane                      | Elm Lane at Park Road North/Elm Lane                          | 217       | 216        | 216        |
| Jct 2 - B2149 Park Road (South)       | B2149 Park Road (South) at Park Road North/Elm Lane           | 181       | 162        | 171        |
| Jct 2 - Park Way                      | Park Way at Park Road North/Elm Lane                          | 144       | 144        | 143        |
| Jct 3 - B2149 Park Road South (North) | B2149 Park Road South (North) at Park Road South/ Solent Road | 118       | 116        | 117        |
| Jct 3 - B2149 Park Road South (South) | B2149 Park Road South (South) at Park Road South/ Solent Road | 140       | 145        | 153        |
| Jct 3 - Solent                        | Solent at Park Road South/ Solent Road                        | 210       | 209        | 209        |
| Jct 4 - B2149 Park Road South         | B2149 Park Road South at Havant Bypass                        | 119       | 120        | 116        |
| Jct 4 - A27 Havant Bypass (East)      | A27 Havant Bypass (East) at Havant Bypass                     | 79        | 76         | 81         |
| Jct 4 - A3023 Langstone Road          | A3023 Langstone Road at Havant Bypass                         | 115       | 120        | 110        |
| Jct 4 - A27 Havant Bypass (West)      | A27 Havant Bypass (West) at Havant Bypass                     | 135       | 131        | 146        |
| Jct 5 - Sea Grove Avenue (North)      | Sea Grove Avenue (North) at Sea Grove Avenue/Selsmore Road    | 5         | 5          | 5          |
| Jct 5 - Selsmore Road                 | Selsmore Road at Sea Grove Avenue/Selsmore Road               | 52        | 53         | 51         |
| Jct 5 - Sea Grove Avenue (South)      | Sea Grove Avenue (South) at Sea Grove Avenue/Selsmore Road    | 9         | 8          | 7          |
| Jct 7 - Newton Ln                     | Newton Ln at Manor Road/Newton Lane                           | 9<br>14   | 18         | 16         |
|                                       | -   | 14<br>55  | 46         | 6          |
| Jct 7 - north                         | north at Manor Road/Newton Lane                               |           |            |            |
| Jct 7 - south                         | south at Manor Road/Newton Lane                               | 29        | 32         | 61         |
| Jct 13 - beachlands west              | beachlands west at Beechlands Roundabout                      | 10        | 15         | 13         |
| Jct 13 - beachlands south             | beachlands south at Beechlands Roundabout                     | 6         | 12         | 9          |
| Jct 13 - beachlands east              | beachlands east at Beechlands Roundabout                      | 7         | 11         | 10         |
| Jct 13 - beachlands north             | beachlands north at Beechlands Roundabout                     | 6         | 6          | 5          |
| Jct 15 - north                        | north at Manor Road/St Mary's Road                            | 6         | 6          | 6          |
| Jct 15 - south                        | south at Manor Road/St Mary's Road                            | 4         | 7          | 6          |
| Jct 15 - St Marys                     | St Marys at Manor Road/St Mary's Road                         | 15        | 11         | 14         |
| Jct 16 - north                        | north at Manor Road/Station Road                              | 106       | 97         | 95         |
| Jct 16 - Station                      | Station at Manor Road/Station Road                            | 31        | 33         | 39         |
| Jct 16 - south                        | south at Manor Road/Station Road                              | 6         | 5          | 5          |
| Jct 18 - Tournerbury                  | Tournerbury at Church Road/St Mary's Road                     | 12        | 9          | 14         |
| Jct 18 - north                        | north at Church Road/St Mary's Road                           | 23        | 10         | 51         |
| Jct 18 - St Marys                     | St Marys at Church Road/St Mary's Road                        | 11        | 11         | 12         |
| Jct 18 - south                        | south at Church Road/St Mary's Road                           | 4         | 3          | 3          |
| Jct 19 - Cherrywood                   | Cherrywood at Elm Grove/Cherrywood Gardens                    | 14        | 10         | 15         |
| Jct 19 - north                        | north at Elm Grove/Cherrywood Gardens                         | 89        | 70         | 76         |
| Jct 19 - south                        | south at Elm Grove/Cherrywood Gardens                         | 73        | 64         | 99         |
| Jct 1A - north                        | north at Northney Junction                                    | 122       | 132        | 124        |
| Jct 1A - south                        | south at Northney Junction                                    | 130       | 128        | 113        |
| Jct 1A - Northney Rd                  | Northney Rd at Northney Junction                              | 45        | 45         | 32         |
| Jct 2A - south                        | south at A3023/West Lane                                      | 7         | 8          | 76         |
| Jct 2A - north                        | north at A3023/West Lane                                      | 170       | 162        | 34         |
| Jct 2A - West Ln                      | West Ln at A3023/West Lane                                    | 28        | 25         | 21         |
| Jct 3A - tech park                    | tech park at Tech Park/Woodbury Road                          | 38        | 40         | 31         |
| Jct 3A - north                        | north at Tech Park/Woodbury Road                              | 29        | 29         | 33         |
| Jct 3A - south                        | south at Tech Park/Woodbury Road                              | 6         | 9          | 3          |
| Jct 4A - south                        | south at A3023/ Yew Tree Road                                 | 132       | 111        | 120        |
| Jct 4A - north                        | north at A3023/ Yew Tree Road                                 | 8         | 7          | -          |
| Jct 4A - Yew Tree                     | Yew Tree at A3023/ Yew Tree Road                              | 8         | 8          | 11         |
| Jct 5A - Copse Ln                     | Copse Ln at A3023/Copse Lane                                  | 10        | 14         | 11         |
| Jct 5A - south                        | south at A3023/Copse Lane                                     | 62        | 50         | 62         |
| Jct 5A - north                        | north at A3023/Copse Lane                                     | 80        | 59         | 45         |
| Jct 6A - Church Rd                    | Church Rd at Mill Rythe Roundabout                            | 45        | 147        | 49         |
| Jct 6A - Manor Rd                     | Manor Rd at Mill Rythe Roundabout                             | 45<br>102 | 147        |            |
|                                       |   |           |            | 129        |
| Jct 6A - Havant Rd                    | Havant Rd at Mill Rythe Roundabout                            | 75        | 186        | 67         |

| Hayling Island Microsimulation Modelling |                  |       |
|--|------------------|-------|
| Mitigation Testing Report                | GB01T19D69_MIT_2 |       |
|  | 05/11/2010       | Page  |
| Testing Report                           | 05/11/2019       | 23/41 |

24/41

#### Table 9. Initial PM Do Minimum Average Max Queue Lengths (m)

|                                       | PM Period   |       |            |            |
|---------------------------------------|---|-------|------------|------------|
|                                       | Movement  | DoMin | DoMin_Mill | DoMin_West |
| Jct 1 - B2199 Petersfield Road        | B2199 Petersfield Road at Park Road North Roundabout          | 150   | 141        | 149        |
| Jct 1 - Elmleigh Road                 | Elmleigh Road at Park Road North Roundabout                   | 187   | 187        | 188        |
| Jct 1 - Park Road North               | Park Road North at Park Road North Roundabout                 | 179   | 172        | 173        |
| Jct 1 - New Road                      | New Road at Park Road North Roundabout                        | 148   | 141        | 145        |
| Jct 2 - B2149 Park Road (North)       | B2149 Park Road (North) at Park Road North/Elm Lane           | 134   | 151        | 146        |
| Jct 2 - Elm Lane                      | Elm Lane at Park Road North/Elm Lane                          | 208   | 211        | 210        |
| Jct 2 - B2149 Park Road (South)       | B2149 Park Road (South) at Park Road North/Elm Lane           | 193   | 189        | 198        |
| Jct 2 - Park Way                      | Park Way at Park Road North/Elm Lane                          | 144   | 144        | 145        |
| Jct 3 - B2149 Park Road South (North) | B2149 Park Road South (North) at Park Road South/ Solent Road | 101   | 100        | 96         |
| Jct 3 - B2149 Park Road South (South) | B2149 Park Road South (South) at Park Road South/ Solent Road | 91    | 93         | 92         |
| Jct 3 - Solent                        | Solent at Park Road South/ Solent Road                        | 208   | 208        | 209        |
| Jct 4 - B2149 Park Road South         | B2149 Park Road South at Havant Bypass                        | 154   | 152        | 156        |
| Jct 4 - A27 Havant Bypass (East)      | A27 Havant Bypass (East) at Havant Bypass                     | 126   | 133        | 137        |
| Jct 4 - A3023 Langstone Road          | A3023 Langstone Road at Havant Bypass                         | 130   | 131        | 120        |
| Jct 4 - A27 Havant Bypass (West)      | A27 Havant Bypass (West) at Havant Bypass                     | 95    | 104        | 104        |
| Jct 5 - Sea Grove Avenue (North)      | Sea Grove Avenue (North) at Sea Grove Avenue/Selsmore Road    | 5     | -          | 5          |
| Jct 5 - Selsmore Road                 | Selsmore Road at Sea Grove Avenue/Selsmore Road               | 41    | 41         | 38         |
| Jct 5 - Sea Grove Avenue (South)      | Sea Grove Avenue (South) at Sea Grove Avenue/Selsmore Road    | 9     | 12         | 9          |
| Jct 7 - Newton Ln                     | Newton Ln at Manor Road/Newton Lane                           | 12    | 14         | 11         |
| Jct 7 - north                         | north at Manor Road/Newton Lane                               | 46    | 31         | 4          |
| Jct 7 - south                         | south at Manor Road/Newton Lane                               | 12    | 10         | 36         |
| Jct 13 - beachlands west              | beachlands west at Beechlands Roundabout                      | 9     | 9          | 7          |
| Jct 13 - beachlands south             | beachlands south at Beechlands Roundabout                     | 3     | 9          | 8          |
| Jct 13 - beachlands east              | beachlands east at Beechlands Roundabout                      | 9     | 9          | 7          |
| Jct 13 - beachlands north             | beachlands north at Beechlands Roundabout                     | 5     | 5          | 5          |
| Jct 15 - north                        | north at Manor Road/St Mary's Road                            | 5     | 8          | 5          |
| Jct 15 - south                        | south at Manor Road/St Mary's Road                            | 4     | 4          | 3          |
| Jct 15 - St Marys                     | St Marys at Manor Road/St Mary's Road                         | 8     | 11         | 7          |
| Jct 16 - north                        | north at Manor Road/Station Road                              | 68    | 64         | 70         |
| Jct 16 - Station                      | Station at Manor Road/Station Road                            | 21    | 21         | 17         |
| Jct 16 - south                        | south at Manor Road/Station Road                              | -     | -          | -          |
| Jct 18 - Tournerbury                  | Tournerbury at Church Road/St Mary's Road                     | 12    | 10         | 14         |
| Jct 18 - north                        | north at Church Road/St Mary's Road                           | 43    | 12         | 26         |
| Jct 18 - St Marys                     | St Marys at Church Road/St Mary's Road                        | 12    | 12         | 10         |
| Jct 18 - south                        | south at Church Road/St Mary's Road                           | 5     | 4          | 4          |
| Jct 19 - Cherrywood                   | Cherrywood at Elm Grove/Cherrywood Gardens                    | 10    | 9          | 10         |
| Jct 19 - north                        | north at Elm Grove/Cherrywood Gardens                         | 93    | 62         | 88         |
| Jct 19 - south                        | south at Elm Grove/Cherrywood Gardens                         | 48    | 59         | 93         |
| Jct 1A - north                        | north at Northney Junction                                    | 307   | 217        | 140        |
| Jct 1A - south                        | south at Northney Junction                                    | 106   | 99         | 82         |
| Jct 1A - Northney Rd                  | Northney Rd at Northney Junction                              | 92    | 79         | 55         |
| Jct 2A - south                        | south at A3023/West Lane                                      | 5     | 9          | 62         |
| Jct 2A - north                        | north at A3023/West Lane                                      | 131   | 133        | 58         |
| Jct 2A - West Ln                      | West Ln at A3023/West Lane                                    | 14    | 14         | 18         |
| Jct 3A - tech park                    | tech park at Tech Park/Woodbury Road                          | 98    | 97         | 86         |
| Jct 3A - north                        | north at Tech Park/Woodbury Road                              | 66    | 52         | 70         |
| Jct 3A - south                        | south at Tech Park/Woodbury Road                              | 17    | 19         | 6          |
| Jct 4A - south                        | south at A3023/ Yew Tree Road                                 | 96    | 108        | 82         |
| Jct 4A - north                        | north at A3023/ Yew Tree Road                                 | 14    | 13         | 8          |
| Jct 4A - Yew Tree                     | Yew Tree at A3023/ Yew Tree Road                              | 12    | 13         | 13         |
| Jct 5A - Copse Ln                     | Copse Ln at A3023/Copse Lane                                  | 8     | 13         | 10         |
| Jct 5A - south                        | south at A3023/Copse Lane                                     | 30    | 31         | 38         |
| Jct 5A - north                        | north at A3023/Copse Lane                                     | 80    | 64         | 35         |
| Jct 6A - Church Rd                    | Church Rd at Mill Rythe Roundabout                            | 43    | 179        | 44         |
| Jct 6A - Manor Rd                     | Manor Rd at Mill Rythe Roundabout                             | 53    | 132        | 75         |
|                                       |   |       |            | 15         |

| Hayling Island Microsimulation Modelling |                  |       |
|--|------------------|-------|
| Mitigation Testing Report                | GB01T19D69_MIT_2 |       |
|  | 07/14/0040       | Page  |
| Testing Report                           | 05/11/2019       | 24/44 |

## Table 10. Initial AM M1a Average Max Queue Lengths (m) AM Period

| MovementM1aJct 1 - B2199 Petersfield RoadB2199 Petersfield Road at Park Road North Roundabout177Jct 1 - Elmleigh RoadElmleigh Road at Park Road North Roundabout62Jct 1 - Park Road NorthPark Road North at Park Road North Roundabout73Jct 1 - New RoadNew Road at Park Road North Roundabout158Jct 2 - B2149 Park Road (North)B2149 Park Road (North) at Park Road North/Elm Lane134Jct 2 - Elm LaneElm Lane at Park Road North/Elm Lane165Jct 2 - B2149 Park Road (South)B2149 Park Road (South) at Park Road North/Elm Lane165Jct 2 - B2149 Park Road (South)B2149 Park Road (South) at Park Road North/Elm Lane134Jct 3 - B2149 Park Road (South)B2149 Park Road South /Elm Lane134Jct 3 - B2149 Park Road South (North)B2149 Park Road South (North) at Park Road South/ Solent Road115Jct 3 - B2149 Park Road South (South)B2149 Park Road South (South) at Park Road South/ Solent Road170Jct 3 - SolentSolent at Park Road South (Solent Road145Jct 4 - B2149 Park Road SouthB2149 Park Road South /Solent Road145Jct 4 - B2149 Park Road SouthB2149 Park Road South /Solent Road145Jct 4 - A27 Havant Bypass (East)A27 Havant Bypass (East) at Havant Bypass98Jct 4 - A27 Havant Bypass (West)A27 Havant Bypass (West) at Havant Bypass115Jct 5 - Sea Grove Avenue (North)Sea Grove Avenue (North) at Sea Grove Avenue/Selsmore Road5Jct 5 - Selsmore RoadSelsmore Road at Sea Grove Avenue/Selsmore Road5 <th>M1a_Mill<br/>177<br/>65<br/>64<br/>159<br/>135<br/>217<br/>172<br/>136<br/>118<br/>173<br/>157<br/>113<br/>89<br/>68</th> <th>M1a_West<br/>176<br/>63<br/>62<br/>158<br/>134<br/>217<br/>177<br/>135<br/>116<br/>171<br/>149<br/>109<br/>85</th> | M1a_Mill<br>177<br>65<br>64<br>159<br>135<br>217<br>172<br>136<br>118<br>173<br>157<br>113<br>89<br>68 | M1a_West<br>176<br>63<br>62<br>158<br>134<br>217<br>177<br>135<br>116<br>171<br>149<br>109<br>85 |
|---|--|--|
| Jct 1 - Elmleigh RoadElmleigh Road at Park Road North Roundabout62Jct 1 - Park Road NorthPark Road North at Park Road North Roundabout73Jct 1 - New RoadNew Road at Park Road North Roundabout158Jct 2 - B2149 Park Road (North)B2149 Park Road (North) at Park Road North/Elm Lane134Jct 2 - Elm LaneElm Lane at Park Road North/Elm Lane217Jct 2 - B2149 Park Road (South)B2149 Park Road (South) at Park Road North/Elm Lane165Jct 2 - Park WayPark Way at Park Road (South) at Park Road North/Elm Lane134Jct 3 - B2149 Park Road South (North)B2149 Park Road South (North) at Park Road South/Solent Road115Jct 3 - B2149 Park Road South (North)B2149 Park Road South (North) at Park Road South/Solent Road115Jct 3 - B2149 Park Road South (South)B2149 Park Road South (South) at Park Road South/Solent Road170Jct 3 - SolentSolent at Park Road South (South) at Park Road South/Solent Road145Jct 4 - B2149 Park Road SouthB2149 Park Road South at Havant Bypass98Jct 4 - A27 Havant Bypass (East)A27 Havant Bypass (East) at Havant Bypass79Jct 4 - A27 Havant Bypass (West)A27 Havant Bypass (West) at Havant Bypass115Jct 5 - Sea Grove Avenue (North)Sea Grove Avenue (North) at Sea Grove Avenue/Selsmore Road5  | 65<br>64<br>159<br>135<br>217<br>172<br>136<br>118<br>173<br>157<br>113<br>89<br>68                    | 63<br>62<br>158<br>134<br>217<br>177<br>135<br>116<br>171<br>149<br>109                          |
| Jct 1 - Park Road NorthPark Road North at Park Road North Roundabout73Jct 1 - New RoadNew Road at Park Road North Roundabout158Jct 2 - B2149 Park Road (North)B2149 Park Road (North) at Park Road North/Elm Lane134Jct 2 - Elm LaneElm Lane at Park Road North/Elm Lane217Jct 2 - B2149 Park Road (South)B2149 Park Road (South) at Park Road North/Elm Lane165Jct 2 - B2149 Park Road (South)B2149 Park Road (South) at Park Road North/Elm Lane165Jct 2 - Park WayPark Way at Park Road North/Elm Lane134Jct 3 - B2149 Park Road South (North)B2149 Park Road South (North) at Park Road South/Solent Road115Jct 3 - B2149 Park Road South (North)B2149 Park Road South (South) at Park Road South/Solent Road170Jct 3 - B2149 Park Road South (South)B2149 Park Road South (South) at Park Road South/Solent Road170Jct 3 - SolentSolent at Park Road South (South) at Park Road South/Solent Road145Jct 4 - B2149 Park Road SouthB2149 Park Road South Solent Road145Jct 4 - A27 Havant Bypass (East)A27 Havant Bypass (East) at Havant Bypass98Jct 4 - A3023 Langstone RoadA3023 Langstone Road at Havant Bypass66Jct 4 - A27 Havant Bypass (West)A27 Havant Bypass (West) at Havant Bypass115Jct 5 - Sea Grove Avenue (North)Sea Grove Avenue (North) at Sea Grove Avenue/Selsmore Road5   | 64<br>159<br>135<br>217<br>172<br>136<br>118<br>173<br>157<br>113<br>89<br>68                          | 62<br>158<br>134<br>217<br>177<br>135<br>116<br>171<br>149<br>109                                |
| Jct 1 - New RoadNew Road at Park Road North Roundabout158Jct 2 - B2149 Park Road (North)B2149 Park Road (North) at Park Road North/Elm Lane134Jct 2 - Elm LaneElm Lane at Park Road North/Elm Lane217Jct 2 - B2149 Park Road (South)B2149 Park Road (South) at Park Road North/Elm Lane165Jct 2 - B2149 Park Road (South)B2149 Park Road (South) at Park Road North/Elm Lane134Jct 3 - B2149 Park Road South (North)B2149 Park Road South (North) at Park Road South/Solent Road115Jct 3 - B2149 Park Road South (North)B2149 Park Road South (South) at Park Road South/Solent Road170Jct 3 - SolentSolent at Park Road South/Solent Road145Jct 4 - B2149 Park Road SouthB2149 Park Road South Solent Road145Jct 4 - A27 Havant Bypass (East)A27 Havant Bypass (East) at Havant Bypass98Jct 4 - A27 Havant Bypass (West)A27 Havant Bypass (West) at Havant Bypass66Jct 4 - A27 Havant Bypass (West)Sea Grove Avenue (North) at Sea Grove Avenue/Selsmore Road5   | 159<br>135<br>217<br>172<br>136<br>118<br>173<br>157<br>113<br>89<br>68                                | 158<br>134<br>217<br>177<br>135<br>116<br>171<br>149<br>109                                      |
| Jct 2 - B2149 Park Road (North)B2149 Park Road (North) at Park Road North/Elm Lane134Jct 2 - Elm LaneElm Lane at Park Road North/Elm Lane217Jct 2 - B2149 Park Road (South)B2149 Park Road (South) at Park Road North/Elm Lane165Jct 2 - Park WayPark Way at Park Road North/Elm Lane134Jct 3 - B2149 Park Road South)B2149 Park Road South (North) at Park Road South/ Solent Road115Jct 3 - B2149 Park Road South (North)B2149 Park Road South (North) at Park Road South/ Solent Road170Jct 3 - B2149 Park Road South (South)B2149 Park Road South (South) at Park Road South/ Solent Road145Jct 3 - SolentSolent at Park Road South / Solent Road145Jct 4 - B2149 Park Road SouthB2149 Park Road South at Park Road South / Solent Road98Jct 4 - A27 Havant Bypass (East)A27 Havant Bypass (East) at Havant Bypass79Jct 4 - A27 Havant Bypass (West)A27 Havant Bypass (West) at Havant Bypass66Jct 4 - A27 Havant Bypass (West)Sea Grove Avenue (North) at Sea Grove Avenue/Selsmore Road5  | 135<br>217<br>172<br>136<br>118<br>173<br>157<br>113<br>89<br>68                                       | 134<br>217<br>177<br>135<br>116<br>171<br>149<br>109   |
| Jct 2 - Elm LaneElm Lane at Park Road North/Elm Lane217Jct 2 - B2149 Park Road (South)B2149 Park Road (South) at Park Road North/Elm Lane165Jct 2 - Park WayPark Way at Park Road North/Elm Lane134Jct 3 - B2149 Park Road South (North)B2149 Park Road South (North) at Park Road South/ Solent Road115Jct 3 - B2149 Park Road South (North)B2149 Park Road South (North) at Park Road South/ Solent Road115Jct 3 - B2149 Park Road South (South)B2149 Park Road South (South) at Park Road South/ Solent Road170Jct 3 - SolentSolent at Park Road South / Solent Road145Jct 4 - B2149 Park Road SouthB2149 Park Road South at Havant Bypass98Jct 4 - A27 Havant Bypass (East)A27 Havant Bypass (East) at Havant Bypass66Jct 4 - A27 Havant Bypass (West)A27 Havant Bypass (West) at Havant Bypass115Jct 5 - Sea Grove Avenue (North)Sea Grove Avenue (North) at Sea Grove Avenue/Selsmore Road5   | 217<br>172<br>136<br>118<br>173<br>157<br>113<br>89<br>68  | 217<br>177<br>135<br>116<br>171<br>149<br>109  |
| Jct 2 - B2149 Park Road (South)B2149 Park Road (South) at Park Road North/Elm Lane165Jct 2 - Park WayPark Way at Park Road North/Elm Lane134Jct 3 - B2149 Park Road South (North)B2149 Park Road South (North) at Park Road South/ Solent Road115Jct 3 - B2149 Park Road South (South)B2149 Park Road South (South) at Park Road South/ Solent Road170Jct 3 - SolentSolent at Park Road South (Solent Road145Jct 4 - B2149 Park Road SouthB2149 Park Road South at Park Road South Solent Road145Jct 4 - A27 Havant Bypass (East)A27 Havant Bypass (East) at Havant Bypass98Jct 4 - A27 Havant Bypass (West)A27 Havant Bypass (West) at Havant Bypass66Jct 4 - A27 Havant Bypass (West)A27 Havant Bypass (West) at Havant Bypass115Jct 5 - Sea Grove Avenue (North)Sea Grove Avenue (North) at Sea Grove Avenue/Selsmore Road5  | 172<br>136<br>118<br>173<br>157<br>113<br>89<br>68   | 177<br>135<br>116<br>171<br>149<br>109   |
| Jct 2 - Park WayPark Way at Park Road North/Elm Lane134Jct 3 - B2149 Park Road South (North)B2149 Park Road South (North) at Park Road South/ Solent Road115Jct 3 - B2149 Park Road South (South)B2149 Park Road South (South) at Park Road South/ Solent Road170Jct 3 - SolentSolent at Park Road South (Solent Road145Jct 4 - B2149 Park Road SouthB2149 Park Road South at Park Road South / Solent Road145Jct 4 - A27 Havant Bypass (East)A27 Havant Bypass (East) at Havant Bypass98Jct 4 - A27 Havant Bypass (West)A27 Havant Bypass (West) at Havant Bypass66Jct 4 - A27 Havant Bypass (West)A27 Havant Bypass (West) at Havant Bypass115Jct 5 - Sea Grove Avenue (North)Sea Grove Avenue (North) at Sea Grove Avenue/Selsmore Road5   | 136<br>118<br>173<br>157<br>113<br>89<br>68  | 135<br>116<br>171<br>149<br>109  |
| Jct 3 - B2149 Park Road South (North)B2149 Park Road South (North) at Park Road South/ Solent Road115Jct 3 - B2149 Park Road South (South)B2149 Park Road South (South) at Park Road South/ Solent Road170Jct 3 - SolentSolent at Park Road South (Solent Road145Jct 4 - B2149 Park Road SouthB2149 Park Road South at Park Road South / Solent Road145Jct 4 - A27 Havant Bypass (East)A27 Havant Bypass (East) at Havant Bypass98Jct 4 - A3023 Langstone RoadA3023 Langstone Road at Havant Bypass66Jct 4 - A27 Havant Bypass (West)A27 Havant Bypass (West) at Havant Bypass115Jct 5 - Sea Grove Avenue (North)Sea Grove Avenue (North) at Sea Grove Avenue/Selsmore Road5  | 118<br>173<br>157<br>113<br>89<br>68   | 116<br>171<br>149<br>109   |
| Jct 3 - B2149 Park Road South (South)B2149 Park Road South (South) at Park Road South/ Solent Road170Jct 3 - SolentSolent at Park Road South/ Solent Road145Jct 4 - B2149 Park Road SouthB2149 Park Road South / Solent Road145Jct 4 - A27 Havant Bypass (East)A27 Havant Bypass (East) at Havant Bypass98Jct 4 - A3023 Langstone RoadA3023 Langstone Road at Havant Bypass66Jct 4 - A27 Havant Bypass (West)A27 Havant Bypass (West) at Havant Bypass115Jct 5 - Sea Grove Avenue (North)Sea Grove Avenue (North) at Sea Grove Avenue/Selsmore Road5  | 173<br>157<br>113<br>89<br>68  | 171<br>149<br>109  |
| Jct 3 - SolentSolent at Park Road South/Solent Road145Jct 4 - B2149 Park Road SouthB2149 Park Road South at Havant Bypass98Jct 4 - A27 Havant Bypass (East)A27 Havant Bypass (East) at Havant Bypass79Jct 4 - A3023 Langstone RoadA3023 Langstone Road at Havant Bypass66Jct 4 - A27 Havant Bypass (West)A27 Havant Bypass (West) at Havant Bypass115Jct 5 - Sea Grove Avenue (North)Sea Grove Avenue (North) at Sea Grove Avenue/Selsmore Road5  | 157<br>113<br>89<br>68   | 149<br>109   |
| Jct 3 - SolentSolent at Park Road South/Solent Road145Jct 4 - B2149 Park Road SouthB2149 Park Road South at Havant Bypass98Jct 4 - A27 Havant Bypass (East)A27 Havant Bypass (East) at Havant Bypass79Jct 4 - A3023 Langstone RoadA3023 Langstone Road at Havant Bypass66Jct 4 - A27 Havant Bypass (West)A27 Havant Bypass (West) at Havant Bypass115Jct 5 - Sea Grove Avenue (North)Sea Grove Avenue (North) at Sea Grove Avenue/Selsmore Road5  | 113<br>89<br>68  | 109  |
| Jct 4 - B2149 Park Road SouthB2149 Park Road South at Havant Bypass98Jct 4 - A27 Havant Bypass (East)A27 Havant Bypass (East) at Havant Bypass79Jct 4 - A3023 Langstone RoadA3023 Langstone Road at Havant Bypass66Jct 4 - A27 Havant Bypass (West)A27 Havant Bypass (West) at Havant Bypass115Jct 5 - Sea Grove Avenue (North)Sea Grove Avenue (North) at Sea Grove Avenue/Selsmore Road5  | 89<br>68   |  |
| Jct 4 - A27 Havant Bypass (East)A27 Havant Bypass (East) at Havant Bypass79Jct 4 - A3023 Langstone RoadA3023 Langstone Road at Havant Bypass66Jct 4 - A27 Havant Bypass (West)A27 Havant Bypass (West) at Havant Bypass115Jct 5 - Sea Grove Avenue (North)Sea Grove Avenue (North) at Sea Grove Avenue/Selsmore Road5   | 68   |  |
| Jct 4 - A3023 Langstone RoadA3023 Langstone Road at Havant Bypass66Jct 4 - A27 Havant Bypass (West)A27 Havant Bypass (West) at Havant Bypass115Jct 5 - Sea Grove Avenue (North)Sea Grove Avenue (North) at Sea Grove Avenue/Selsmore Road5  | 68   |  |
| Jct 4 - A27 Havant Bypass (West)A27 Havant Bypass (West) at Havant Bypass115Jct 5 - Sea Grove Avenue (North)Sea Grove Avenue (North) at Sea Grove Avenue/Selsmore Road5   |  | 68   |
| Jct 5 - Sea Grove Avenue (North)       Sea Grove Avenue (North) at Sea Grove Avenue/Selsmore Road       5   | 96   | 99   |
|   | 5  | -  |
| Jct 5 - Selsmore Road Selsmore Road at Sea Grove Avenue/Selsmore Road 59  | 66   | 66   |
| Jct 5 - Sea Grove Avenue (South) Sea Grove Avenue (South) at Sea Grove Avenue/Selsmore Road 6   | 6  | 4  |
| Jct 7 - Newton Ln Newton Ln at Manor Road/Newton Lane 10  | 13   | 15   |
| Jct 7 - north north at Manor Road/Newton Lane 7   | 6  | 7  |
| Jct 7 - south south at Manor Road/Newton Lane 49  | 50   | 52   |
| Jct 13 - beachlands west beachlands west at Beechlands Roundabout 8   | 9  | 5  |
| Jct 13 - beachlands west to beachlands south at Beechlands Roundabout 2   | 3  | 3  |
| Jct 13 - beachlands south beachlands east at Beechlands Roundabout 5  | 6  | 6  |
|   | 3  |  |
|   | -  | 4  |
|   | - 7  | -  |
|   | 8  | 7<br>7   |
|   |  |  |
| Jct 16 - north     north at Manor Road/Station Road     35       Jct 16 - Station     Station at Manor Road/Station Road     35   | 32   | 51   |
| Jct 16 - Station     Station at Manor Road/Station Road     25  | 31   | 19   |
| Jct 16 - south south at Manor Road/Station Road -   | 6  | -  |
| Jct 18 - Tournerbury Tournerbury at Church Road/St Mary's Road 6  | 9  | 7  |
| Jct 18 - north north at Church Road/St Mary's Road 34   | 4  | 27   |
| Jct 18 - St MarysSt Marys at Church Road/St Mary's Road17   | 15   | 18   |
| Jct 18 - south south at Church Road/St Mary's Road 1  | 1  | 1  |
| Jct 19 - CherrywoodCherrywood at Elm Grove/Cherrywood Gardens15   | 17   | 17   |
| Jct 19 - north north at Elm Grove/Cherrywood Gardens 49   | 38   | 56   |
| Jct 19 - south south at Elm Grove/Cherrywood Gardens 107  | 111  | 114  |
| Jct 1A - north north at Northney Junction 103   | 101  | 108  |
| Jct 1A - south south at Northney Junction 268   | 253  | 271  |
| Jct 1A - Northney RdNorthney Rd at Northney Junction162   | 153  | 161  |
| Jct 2A - south south at A3023/West Lane 30  | 26   | 146  |
| Jct 2A - north north at A3023/West Lane 141   | 168  | 27   |
| Jct 2A - West Ln West Ln at A3023/West Lane 81  | 109  | 57   |
| Jct 3A - tech parktech park at Tech Park/Woodbury Road21  | 23   | 22   |
| Jct 3A - northnorth at Tech Park/Woodbury Road72  | 102  | 96   |
| Jct 3A - southsouth at Tech Park/Woodbury Road6   | 7  | 3  |
| Jct 4A - south south at A3023/ Yew Tree Road 124  | 69   | 96   |
| Jct 4A - north north at A3023/ Yew Tree Road -  | -  | -  |
| Jct 4A - Yew TreeYew Tree at A3023/ Yew Tree Road4  | 6  | 7  |
| Jct 5A - Copse Ln Copse Ln at A3023/Copse Lane 7  | 14   | 7  |
| Jct 5A - south south at A3023/Copse Lane 52   | 47   | 55   |
| Jct 5A - north north at A3023/Copse Lane 3  | 9  | 10   |
| Jct 6A - Church RdChurch Rd at Mill Rythe Roundabout92  | 205  | 111  |
| Jct 6A - Manor Rd Manor Rd at Mill Rythe Roundabout 228   | 115  | 256  |
| Jct 6A - Havant Rd Havant Rd at Mill Rythe Roundabout 29  | 192  | 46   |

| Hayling Island Microsimulation Modelling |                  |       |
|--|------------------|-------|
| Mitigation Testing Report                | GB01T19D69_MIT_2 |       |
|  | 05/11/2010       | Page  |
| Testing Report                           | 05/11/2019       | 25/41 |

#### Table 11. Initial IP M1a Average Max Queue Lengths (m)

|   | Table 11. Initial IP M1a Average Max Queue Lengths (m)        |          |           |           |
|---|---|----------|-----------|-----------|
|   | IP Period   |          |           |           |
|   | Movement  | M1a      | M1a_Mill  | M1a_West  |
| Jct 1 - B2199 Petersfield Road          | B2199 Petersfield Road at Park Road North Roundabout          | 175      | 174       | 176       |
| Jct 1 - Elmleigh Road                   | Elmleigh Road at Park Road North Roundabout                   | 187      | 187       | 187       |
| Jct 1 - Park Road North                 | Park Road North at Park Road North Roundabout                 | 82       | 82        | 90        |
| Jct 1 - New Road                        | New Road at Park Road North Roundabout                        | 134      | 142       | 139       |
| Jct 2 - B2149 Park Road (North)         | B2149 Park Road (North) at Park Road North/Elm Lane           | 200      | 192       | 192       |
| Jct 2 - Elm Lane                        | Elm Lane at Park Road North/Elm Lane                          | 216      | 216       | 216       |
| Jct 2 - B2149 Park Road (South)         | B2149 Park Road (South) at Park Road North/Elm Lane           | 177      | 164       | 171       |
| Jct 2 - Park Way                        | Park Way at Park Road North/Elm Lane                          | 144      | 143       | 143       |
| Jct 3 - B2149 Park Road South (North)   | B2149 Park Road South (North) at Park Road South/ Solent Road | 116      | 119       | 117       |
| Jct 3 - B2149 Park Road South (South)   | B2149 Park Road South (South) at Park Road South/ Solent Road | 142      | 141       | 153       |
| Jct 3 - Solent                          | Solent at Park Road South/ Solent Road                        | 210      | 210       | 209       |
| Jct 4 - B2149 Park Road South           | B2149 Park Road South at Havant Bypass                        | 119      | 116       | 116       |
| Jct 4 - A27 Havant Bypass (East)        | A27 Havant Bypass (East) at Havant Bypass                     | 81       | 77        | 81        |
| Jct 4 - A3023 Langstone Road            | A3023 Langstone Road at Havant Bypass                         | 107      | 107       | 110       |
| Jct 4 - A27 Havant Bypass (West)        | A27 Havant Bypass (West) at Havant Bypass                     | 127      | 130       | 146       |
| Jct 5 - Sea Grove Avenue (North)        | Sea Grove Avenue (North) at Sea Grove Avenue/Selsmore Road    | 5        | 5         | 5         |
| Jct 5 - Selsmore Road                   | Selsmore Road at Sea Grove Avenue/Selsmore Road               | 48       | 52        | 51        |
| Jct 5 - Sea Grove Avenue (South)        | Sea Grove Avenue (South) at Sea Grove Avenue/Selsmore Road    | 10       | 8         | 7         |
| Jct 7 - Newton Ln                       | Newton Ln at Manor Road/Newton Lane                           | 16       | 13        | 16        |
| Jct 7 - north                           | north at Manor Road/Newton Lane                               | 7        | 6         | 6         |
| Jct 7 - south                           | south at Manor Road/Newton Lane                               | 56       | 50        | 61        |
| Jct 13 - beachlands west                | beachlands west at Beechlands Roundabout                      | 14       | 12        | 13        |
| Jct 13 - beachlands south               | beachlands south at Beechlands Roundabout                     | 7        | 9         | 9         |
| Jct 13 - beachlands east                | beachlands east at Beechlands Roundabout                      | 10       | 12        | 10        |
| Jct 13 - beachlands north               | beachlands north at Beechlands Roundabout                     | 6        | 7         | 5         |
| Jct 15 - north                          | north at Manor Road/St Mary's Road                            | 12       | 4         | 6         |
| Jct 15 - south                          | south at Manor Road/St Mary's Road                            | 5        | 9         | 6         |
| Jct 15 - St Marys                       | St Marys at Manor Road/St Mary's Road                         | 15       | 15        | 14        |
| Jct 16 - north                          | north at Manor Road/Station Road                              | 84       | 92        | 95        |
| Jct 16 - Station                        | Station at Manor Road/Station Road                            | 31       | 41        | 39        |
| Jct 16 - south                          | south at Manor Road/Station Road                              | 3        | 5         | 5         |
| Jct 18 - Tournerbury                    | Tournerbury at Church Road/St Mary's Road                     | 13       | 15        | 14        |
| Jct 18 - north                          | north at Church Road/St Mary's Road                           | 28       | 13        | 51        |
| Jct 18 - St Marys                       | St Marys at Church Road/St Mary's Road                        | 10       | 13        | 12        |
| Jct 18 - south                          | south at Church Road/St Mary's Road                           | 3        | 3         | 3         |
| Jct 19 - Cherrywood                     | Cherrywood at Elm Grove/Cherrywood Gardens                    | 13       | 13        | 15        |
| Jct 19 - north                          | north at Elm Grove/Cherrywood Gardens                         | 89       | 66        | 76        |
| Jct 19 - south                          | south at Elm Grove/Cherrywood Gardens                         | 107      | 112       | 99        |
| Jct 1A - north                          | north at Northney Junction                                    | 123      | 123       | 124       |
| Jct 1A - south                          | south at Northney Junction                                    | 121      | 102       | 113       |
| Jct 1A - Northney Rd                    | Northney Rd at Northney Junction                              | 31       | 34        | 32        |
| Jct 2A - south                          | south at A3023/West Lane                                      | 5        | 10        | 76        |
| Jct 2A - north                          | north at A3023/West Lane                                      | 116      | 114       | 34        |
| Jct 2A - West Ln                        | West Ln at A3023/West Lane                                    | 22       | 50        | 21        |
| Jct 3A - tech park                      | tech park at Tech Park/Woodbury Road                          | 34       | 39        | 31        |
| Jct 3A - north                          | north at Tech Park/Woodbury Road                              | 32       | 28        | 33        |
| Jct 3A - south                          | south at Tech Park/Woodbury Road                              | 6        | 3         | 3         |
| Jct 4A - south                          | south at A3023/ Yew Tree Road                                 | 81       | 86        | 120       |
| Jct 4A - north                          | north at A3023/ Yew Tree Road                                 | -        | -         | -         |
| Jct 4A - Yew Tree                       | Yew Tree at A3023/ Yew Tree Road                              | 10       | 7         | 11        |
| Jct 5A - Copse Ln                       | Copse Ln at A3023/Copse Lane                                  | 10       | 10        | 11        |
| Jct 5A - copse Li                       | south at A3023/Copse Lane                                     | 35       | 30        | 62        |
| Jct 5A - south                          | north at A3023/Copse Lane                                     | 55<br>9  | 50<br>15  | 45        |
| Jct 6A - Church Rd                      | Church Rd at Mill Rythe Roundabout                            | 52       | 176       | 49        |
| Jct 6A - Church Rd<br>Jct 6A - Manor Rd | Manor Rd at Mill Rythe Roundabout                             | 52<br>92 | 92        |           |
| Jct 6A - Manor Rd<br>Jct 6A - Havant Rd | Havant Rd at Mill Rythe Roundabout                            | 92<br>55 | 92<br>165 | 129<br>67 |
|   | ומימות הע מרואווו הצרופ הטעוועמטטער                           | 22       | COT       | 07        |

| Hayling Island Microsimulation Modelling |                  |       |
|--|------------------|-------|
| Mitigation Testing Report                | GB01T19D69_MIT_2 |       |
|  | 05/44/2010       | Page  |
| Testing Report                           | 05/11/2019       | 26/41 |

27/41

## Table 12. Initial PM M1a Average Max Queue Lengths (m) PM Period

|                                       | PM Period   |         |          |          |
|---------------------------------------|---|---------|----------|----------|
|                                       | Movement  | M1a     | M1a_Mill | M1a_West |
| Jct 1 - B2199 Petersfield Road        | B2199 Petersfield Road at Park Road North Roundabout          | 149     | 160      | 149      |
| Jct 1 - Elmleigh Road                 | Elmleigh Road at Park Road North Roundabout                   | 188     | 187      | 188      |
| Jct 1 - Park Road North               | Park Road North at Park Road North Roundabout                 | 178     | 172      | 173      |
| Jct 1 - New Road                      | New Road at Park Road North Roundabout                        | 143     | 141      | 145      |
| Jct 2 - B2149 Park Road (North)       | B2149 Park Road (North) at Park Road North/Elm Lane           | 141     | 140      | 146      |
| Jct 2 - Elm Lane                      | Elm Lane at Park Road North/Elm Lane                          | 208     | 212      | 210      |
| Jct 2 - B2149 Park Road (South)       | B2149 Park Road (South) at Park Road North/Elm Lane           | 202     | 205      | 198      |
| Jct 2 - Park Way                      | Park Way at Park Road North/Elm Lane                          | 144     | 144      | 145      |
| Jct 3 - B2149 Park Road South (North) | B2149 Park Road South (North) at Park Road South/ Solent Road | 96      | 96       | 96       |
| Jct 3 - B2149 Park Road South (South) | B2149 Park Road South (South) at Park Road South/ Solent Road | 90      | 93       | 92       |
| Jct 3 - Solent                        | Solent at Park Road South/ Solent Road                        | 208     | 207      | 209      |
| Jct 4 - B2149 Park Road South         | B2149 Park Road South at Havant Bypass                        | 156     | 155      | 156      |
| Jct 4 - A27 Havant Bypass (East)      | A27 Havant Bypass (East) at Havant Bypass                     | 132     | 136      | 137      |
| Jct 4 - A3023 Langstone Road          | A3023 Langstone Road at Havant Bypass                         | 122     | 123      | 120      |
| Jct 4 - A27 Havant Bypass (West)      | A27 Havant Bypass (West) at Havant Bypass                     | 95      | 93       | 104      |
|                                       |   | 5       | -        | 5        |
| Jct 5 - Sea Grove Avenue (North)      | Sea Grove Avenue (North) at Sea Grove Avenue/Selsmore Road    | 38      | - 45     | 38       |
| Jct 5 - Selsmore Road                 | Selsmore Road at Sea Grove Avenue/Selsmore Road               |         |          |          |
| Jct 5 - Sea Grove Avenue (South)      | Sea Grove Avenue (South) at Sea Grove Avenue/Selsmore Road    | 9       | 10       | 9        |
| Jct 7 - Newton Ln                     | Newton Ln at Manor Road/Newton Lane                           | 11      | 15       | 11       |
| Jct 7 - north                         | north at Manor Road/Newton Lane                               | 3       | 5        | 4        |
| Jct 7 - south                         | south at Manor Road/Newton Lane                               | 34      | 39       | 36       |
| Jct 13 - beachlands west              | beachlands west at Beechlands Roundabout                      | 6       | 7        | 7        |
| Jct 13 - beachlands south             | beachlands south at Beechlands Roundabout                     | 6       | 8        | 8        |
| Jct 13 - beachlands east              | beachlands east at Beechlands Roundabout                      | 7       | 13       | 7        |
| Jct 13 - beachlands north             | beachlands north at Beechlands Roundabout                     | 4       | 3        | 5        |
| Jct 15 - north                        | north at Manor Road/St Mary's Road                            | 8       | 6        | 5        |
| Jct 15 - south                        | south at Manor Road/St Mary's Road                            | 2       | 5        | 3        |
| Jct 15 - St Marys                     | St Marys at Manor Road/St Mary's Road                         | 8       | 13       | 7        |
| Jct 16 - north                        | north at Manor Road/Station Road                              | 66      | 62       | 70       |
| Jct 16 - Station                      | Station at Manor Road/Station Road                            | 19      | 21       | 17       |
| Jct 16 - south                        | south at Manor Road/Station Road                              | -       | -        | -        |
| Jct 18 - Tournerbury                  | Tournerbury at Church Road/St Mary's Road                     | 12      | 12       | 14       |
| Jct 18 - north                        | north at Church Road/St Mary's Road                           | 30      | 6        | 26       |
| Jct 18 - St Marys                     | St Marys at Church Road/St Mary's Road                        | 9       | 10       | 10       |
| Jct 18 - south                        | south at Church Road/St Mary's Road                           | 3       | 5        | 4        |
| Jct 19 - Cherrywood                   | Cherrywood at Elm Grove/Cherrywood Gardens                    | 15      | 13       | 10       |
| Jct 19 - north                        | north at Elm Grove/Cherrywood Gardens                         | 84      | 84       | 88       |
| Jct 19 - south                        | south at Elm Grove/Cherrywood Gardens                         | 93      | 92       | 93       |
| Jct 1A - north                        | north at Northney Junction                                    | 140     | 139      | 140      |
| Jct 1A - south                        | south at Northney Junction                                    | 83      | 56       | 82       |
| Jct 1A - Northney Rd                  | Northney Rd at Northney Junction                              | 45      | 40       | 55       |
| Jct 2A - south                        | south at A3023/West Lane                                      | 4       | 8        | 62       |
| Jct 2A - north                        | north at A3023/West Lane                                      | 106     | 102      | 58       |
| Jct 2A - West Ln                      | West Ln at A3023/West Lane                                    | 11      | 25       | 18       |
| Jct 3A - tech park                    | tech park at Tech Park/Woodbury Road                          | 84      | 80       | 86       |
| Jct 3A - north                        | north at Tech Park/Woodbury Road                              | 68      | 65       | 70       |
| Jct 3A - south                        | south at Tech Park/Woodbury Road                              | 8       | 9        | 6        |
| Jct 4A - south                        | south at A3023/ Yew Tree Road                                 | 81      | 64       | 82       |
| Jct 4A - north                        | north at A3023/ Yew Tree Road                                 | 4       | -        | 8        |
| Jct 4A - Yew Tree                     | Yew Tree at A3023/ Yew Tree Road                              | 4<br>11 | 11       | 13       |
| Jct 5A - Copse Ln                     | Copse Ln at A3023/Copse Lane                                  | 11      | 9        | 15       |
| Jct 5A - copse Lh<br>Jct 5A - south   | south at A3023/Copse Lane                                     | 43      | 9<br>31  |          |
|                                       |   |         |          | 38       |
| Jct 5A - north                        | north at A3023/Copse Lane                                     | 21      | 6<br>155 | 35       |
| Jct 6A - Church Rd                    | Church Rd at Mill Rythe Roundabout                            | 45      | 155      | 44       |
| Jct 6A - Manor Rd                     | Manor Rd at Mill Rythe Roundabout                             | 50      | 71       | 75       |
| Jct 6A - Havant Rd                    | Havant Rd at Mill Rythe Roundabout                            | 61      | 165      | 64       |

| Hayling Island Microsimulation Modelling |                  |       |
|--|------------------|-------|
| Mitigation Testing Report                | GB01T19D69_MIT_2 |       |
|  |                  | Page  |
| Testing Report                           | 05/11/2019       | 27/44 |

#### Table 13. Secondary AM Do Minimum Average Max Queue Lengths (m)

|                                       | AMPeriod  |            |                 |
|---------------------------------------|---|------------|-----------------|
|                                       | Movement  | DoMin      | DoMin_Langstone |
| Jct 1 - B2199 Petersfield Road        | B2199 Petersfield Road at Park Road North Roundabout                    | 176        | 178             |
| Jct 1 - Elmleigh Road                 | Elmleigh Road at Park Road North Roundabout                             | 145        | 88              |
| Jct 1 - Park Road North               | Park Road North at Park Road North Roundabout                           | 69         | 61              |
| Jct 1 - New Road                      | New Road at Park Road North Roundabout                                  | 158        | 158             |
| Jct 2 - B2149 Park Road (North)       | B2149 Park Road (North) at Park Road North/Elm Lane                     | 352        | 270             |
| Jct 2 - Elm Lane                      | Elm Lane at Park Road North/Elm Lane                                    | 219        | 219             |
| Jct 2 - B2149 Park Road (South)       | B2149 Park Road (South) at Park Road North/Elm Lane                     | 163        | 163             |
| Jct 2 - Park Way                      | Park Way at Park Road North/Elm Lane                                    | 137        | 134             |
| Jct 3 - B2149 Park Road South (North) | B2149 Park Road South (North) at Park Road South/ Solent Road           | 373        | 317             |
| Jct 3 - B2149 Park Road South (South) | B2149 Park Road South (South) at Park Road South/ Solent Road           | 178        | 187             |
| Jct 3 - Solent                        | Solent at Park Road South/ Solent Road                                  | 212        | 205             |
| Jct 4 - B2149 Park Road South         | B2149 Park Road South at Havant Bypass                                  | 239        | 234             |
| Jct 4 - A27 Havant Bypass (East)      | A27 Havant Bypass (East) at Havant Bypass                               | 224        | 154             |
| Jct 4 - A3023 Langstone Road          | A3023 Langstone Road at Havant Bypass                                   | 178        | 161             |
| Jct 4 - A27 Havant Bypass (West)      | A27 Havant Bypass (West) at Havant Bypass                               | 483        | 378             |
| Jct 5 - Sea Grove Avenue (North)      | Sea Grove Avenue (North) at Sea Grove Avenue/Selsmore Road              | -          | 5               |
| Jct 5 - Selsmore Road                 | Selsmore Road at Sea Grove Avenue/Selsmore Road                         | 64         | 62              |
| Jct 5 - Sea Grove Avenue (South)      | Sea Grove Avenue (South) at Sea Grove Avenue/Selsmore Road              | 4          | 4               |
| Jct 7 - Newton Ln                     | Newton Ln at Manor Road/Newton Lane                                     | 8          | 10              |
| Jct 7 - north                         | north at Manor Road/Newton Lane   | 29         | 28              |
| Jct 7 - south                         | south at Manor Road/Newton Lane   | 36         | 25              |
| Jct 13 - beachlands west              | beachlands west at Beechlands Roundabout                                | 6          | 5               |
| Jct 13 - beachlands south             | beachlands south at Beechlands Roundabout                               | 2          | 5               |
| Jct 13 - beachlands east              | beachlands east at Beechlands Roundabout                                | 8          | 7               |
| Jct 13 - beachlands north             | beachlands north at Beechlands Roundabout                               | 4          | 5               |
| Jct 15 - north                        | north at Manor Road/St Mary's Road                                      | 4          | 4               |
| Jct 15 - south                        | south at Manor Road/St Mary's Road                                      | 2          | 2               |
| Jct 15 - St Marys                     | St Marys at Manor Road/St Mary's Road                                   | 7          | 8               |
| Jct 16 - north                        | north at Manor Road/Station Road  | 56         | 46              |
| Jct 16 - Station                      | Station at Manor Road/Station Road                                      | 30         | 21              |
| Jct 16 - south                        | south at Manor Road/Station Road  | -          | _               |
| Jct 18 - Tournerbury                  | Tournerbury at Church Road/St Mary's Road                               | 10         | 7               |
| Jct 18 - north                        | north at Church Road/St Mary's Road                                     | 19         | 16              |
| Jct 18 - St Marys                     | St Marys at Church Road/St Mary's Road                                  | 17         | 14              |
| Jct 18 - south                        | south at Church Road/St Mary's Road                                     | 2          | 3               |
| Jct 19 - Cherrywood                   | Cherrywood at Elm Grove/Cherrywood Gardens                              | 16         | 11              |
| Jct 19 - north                        | north at Elm Grove/Cherrywood Gardens                                   | 27         | 42              |
| Jct 19 - south                        | south at Elm Grove/Cherrywood Gardens                                   | _,<br>72   | 75              |
| Jct 1A - north                        | north at Northney Junction  | 120        | 103             |
| Jct 1A - south                        | south at Northney Junction  | 277        | 232             |
| Jct 1A - Northney Rd                  | Northney Rd at Northney Junction  | 171        | 144             |
| Jct 2A - south                        | south at A3023/West Lane  | 238        | 215             |
| Jct 2A - north                        | north at A3023/West Lane  | 264        | 280             |
| Jct 2A - West Ln                      | West Ln at A3023/West Lane  | 105        | 111             |
| Jct 3A - tech park                    | tech park at Tech Park/Woodbury Road                                    | 39         | 39              |
| Jct 3A - north                        | north at Tech Park/Woodbury Road  | 105        | 104             |
| Jct 3A - south                        | south at Tech Park/Woodbury Road  | 168        | 98              |
| Jct 4A - south                        | south at A3023/ Yew Tree Road   | 189        | 181             |
| Jct 4A - north                        | north at A3023/ Yew Tree Road   | -          | 3               |
| Jct 4A - Yew Tree                     | Yew Tree at A3023/ Yew Tree Road  | 6          | 6               |
| Jct 5A - Copse Ln                     | Copse Ln at A3023/Copse Lane  | 11         | 8               |
| Jct 5A - south                        | south at A3023/Copse Lane   | 90         | 8<br>79         |
| Jct 5A - south<br>Jct 5A - north      | north at A3023/Copse Lane   | 90<br>42   | 42              |
|                                       | · ·   |            |                 |
| Jct 6A - Church Rd                    | Church Rd at Mill Rythe Roundabout<br>Manor Rd at Mill Rythe Roundabout | 108<br>368 | 84<br>207       |
| Jct 6A - Manor Rd                     | Havant Rd at Mill Rythe Roundabout                                      | 368<br>34  | 307<br>39       |
| Jct 6A - Havant Rd                    | וומימות וע מרויוווו ווארווב הטעוועמטטער                                 | 54         | 57              |

Hayling Island Microsimulation Modelling

| Mitigation Testing Report | GB01T19D69_MIT_2 |       |
|---------------------------|------------------|-------|
| Tashing Demont            | 05/11/2010       | Page  |
| Testing Report            | 05/11/2019       | 28/41 |

# **SYST(A**

#### Table 14. Secondary IP Do Minimum Average Max Queue Lengths (m)

|                                       | IP Period   | ,      |                        |
|---------------------------------------|---|--------|------------------------|
|                                       | Movement  | DoMin  | DoMin Longstone        |
| Jct 1 - B2199 Petersfield Road        | B2199 Petersfield Road at Park Road North Roundabout          | 176    | DoMin_Langstone<br>174 |
| Jct 1 - Elmleigh Road                 | Elmleigh Road at Park Road North Roundabout                   | 170    | 174                    |
| Jct 1 - Park Road North               | Park Road North at Park Road North Roundabout                 | 89     | 84                     |
| Jct 1 - New Road                      | New Road at Park Road North Roundabout                        | 138    | 132                    |
| Jct 2 - B2149 Park Road (North)       | B2149 Park Road (North) at Park Road North/Elm Lane           | 158    | 198                    |
| Jct 2 - Elm Lane                      |   | 217    | 215                    |
|                                       | Elm Lane at Park Road North/Elm Lane                          | 181    | 171                    |
| Jct 2 - B2149 Park Road (South)       | B2149 Park Road (South) at Park Road North/Elm Lane           |        |                        |
| Jct 2 - Park Way                      | Park Way at Park Road North/Elm Lane                          | 144    | 144                    |
| Jct 3 - B2149 Park Road South (North) | B2149 Park Road South (North) at Park Road South/Solent Road  | 118    | 118                    |
| Jct 3 - B2149 Park Road South (South) | B2149 Park Road South (South) at Park Road South/ Solent Road | 140    | 155                    |
| Jct 3 - Solent                        | Solent at Park Road South/ Solent Road                        | 210    | 210                    |
| Jct 4 - B2149 Park Road South         | B2149 Park Road South at Havant Bypass                        | 119    | 119                    |
| Jct 4 - A27 Havant Bypass (East)      | A27 Havant Bypass (East) at Havant Bypass                     | 79     | 81                     |
| Jct 4 - A3023 Langstone Road          | A3023 Langstone Road at Havant Bypass                         | 115    | 116                    |
| Jct 4 - A27 Havant Bypass (West)      | A27 Havant Bypass (West) at Havant Bypass                     | 135    | 126                    |
| Jct 5 - Sea Grove Avenue (North)      | Sea Grove Avenue (North) at Sea Grove Avenue/Selsmore Road    | 5      | 5                      |
| Jct 5 - Selsmore Road                 | Selsmore Road at Sea Grove Avenue/Selsmore Road               | 52     | 56                     |
| Jct 5 - Sea Grove Avenue (South)      | Sea Grove Avenue (South) at Sea Grove Avenue/Selsmore Road    | 9      | 8                      |
| Jct 7 - Newton Ln                     | Newton Ln at Manor Road/Newton Lane                           | 14     | 18                     |
| Jct 7 - north                         | north at Manor Road/Newton Lane                               | 55     | 44                     |
| Jct 7 - south                         | south at Manor Road/Newton Lane                               | 29     | 25                     |
| Jct 13 - beachlands west              | beachlands west at Beechlands Roundabout                      | 10     | 13                     |
| Jct 13 - beachlands south             | beachlands south at Beechlands Roundabout                     | 6      | 7                      |
| Jct 13 - beachlands east              | beachlands east at Beechlands Roundabout                      | 7      | 18                     |
| Jct 13 - beachlands north             | beachlands north at Beechlands Roundabout                     | 6      | 5                      |
| Jct 15 - north                        | north at Manor Road/St Mary's Road                            | 6      | 6                      |
| Jct 15 - south                        | south at Manor Road/St Mary's Road                            | 4      | 6                      |
| Jct 15 - St Marys                     | St Marys at Manor Road/St Mary's Road                         | 15     | 12                     |
| Jct 16 - north                        | north at Manor Road/Station Road                              | 106    | 99                     |
| Jct 16 - Station                      | Station at Manor Road/Station Road                            | 31     | 34                     |
| Jct 16 - south                        | south at Manor Road/Station Road                              | 6      | 6                      |
| Jct 18 - Tournerbury                  | Tournerbury at Church Road/St Mary's Road                     | 12     | 12                     |
| Jct 18 - north                        | north at Church Road/St Mary's Road                           | 23     | 31                     |
| Jct 18 - St Marys                     | St Marys at Church Road/St Mary's Road                        | 11     | 11                     |
| Jct 18 - south                        | south at Church Road/St Mary's Road                           | 4      | 3                      |
| Jct 19 - Cherrywood                   | Cherrywood at Elm Grove/Cherrywood Gardens                    | 14     | 15                     |
| Jct 19 - north                        | north at Elm Grove/Cherrywood Gardens                         | 89     | 88                     |
| Jct 19 - south                        | south at Elm Grove/Cherrywood Gardens                         | 73     | 81                     |
| Jct 1A - north                        | north at Northney Junction                                    | 122    | 131                    |
| Jct 1A - south                        | south at Northney Junction                                    | 130    | 130                    |
| Jct 1A - Northney Rd                  | Northney Rd at Northney Junction                              | 45     | 37                     |
| Jct 2A - south                        | south at A3023/West Lane                                      | 7      | 13                     |
| Jct 2A - north                        | north at A3023/West Lane                                      | 170    | 159                    |
| Jct 2A - West Ln                      | West Ln at A3023/West Lane                                    | 28     | 30                     |
| Jct 3A - tech park                    | tech park at Tech Park/Woodbury Road                          | 38     | 39                     |
| Jct 3A - north                        | north at Tech Park/Woodbury Road                              | 29     | 21                     |
| Jct 3A - south                        | south at Tech Park/Woodbury Road                              | 6      | 10                     |
| Jct 4A - south                        | south at A3023/ Yew Tree Road                                 | 132    | 171                    |
| Jct 4A - south                        | north at A3023/ Yew Tree Road                                 | 8      | 6                      |
| Jct 4A - Yew Tree                     | Yew Tree at A3023/ Yew Tree Road                              | 8<br>8 | 9                      |
|                                       |   |        |                        |
| Jct 5A - Copse Ln                     | Copse Ln at A3023/Copse Lane                                  | 10     | 11                     |
| Jct 5A - south                        | south at A3023/Copse Lane                                     | 62     | 59                     |
| Jct 5A - north                        | north at A3023/Copse Lane                                     | 80     | 63                     |
| Jct 6A - Church Rd                    | Church Rd at Mill Rythe Roundabout                            | 45     | 59                     |
| Jct 6A - Manor Rd                     | Manor Rd at Mill Rythe Roundabout                             | 102    | 121                    |
| Jct 6A - Havant Rd                    | Havant Rd at Mill Rythe Roundabout                            | 75     | 68                     |

Hayling Island Microsimulation Modelling

| Mitigation Testing Report | GB01T19D69_MIT_2 |    |
|---------------------------|------------------|----|
| Testing Report            | 05/11/2019       | 20 |

#### Table 15. Secondary PM Do Minimum Average Max Queue Lengths (m)

|                                       | PM Period   | ,          |                 |
|---------------------------------------|---|------------|-----------------|
|                                       | Movement  | DoMin      | DoMin_Langstone |
| Jct 1 - B2199 Petersfield Road        | B2199 Petersfield Road at Park Road North Roundabout          | 150        | 156             |
| Jct 1 - Elmleigh Road                 | Elmleigh Road at Park Road North Roundabout                   | 187        | 187             |
| Jct 1 - Park Road North               | Park Road North at Park Road North Roundabout                 | 179        | 189             |
| Jct 1 - New Road                      | New Road at Park Road North Roundabout                        | 148        | 149             |
| Jct 2 - B2149 Park Road (North)       | B2149 Park Road (North) at Park Road North/Elm Lane           | 134        | 139             |
| Jct 2 - Elm Lane                      | Elm Lane at Park Road North/Elm Lane                          | 208        | 207             |
| Jct 2 - B2149 Park Road (South)       | B2149 Park Road (South) at Park Road North/Elm Lane           | 193        | 190             |
| Jct 2 - Park Way                      | Park Way at Park Road North/Elm Lane                          | 144        | 144             |
| Jct 3 - B2149 Park Road South (North) | B2149 Park Road South (North) at Park Road South/ Solent Road | 101        | 95              |
| Jct 3 - B2149 Park Road South (South) | B2149 Park Road South (South) at Park Road South/ Solent Road | 91         | 90              |
| Jct 3 - Solent                        | Solent at Park Road South/ Solent Road                        | 208        | 208             |
| Jct 4 - B2149 Park Road South         | B2149 Park Road South at Havant Bypass                        | 200<br>154 | 148             |
| Jct 4 - A27 Havant Bypass (East)      | A27 Havant Bypass (East) at Havant Bypass                     | 126        | 135             |
| Jct 4 - A3023 Langstone Road          | A3023 Langstone Road at Havant Bypass                         | 120        | 133             |
| Jct 4 - A27 Havant Bypass (West)      | A27 Havant Bypass (West) at Havant Bypass                     | 95         | 94              |
| Jct 5 - Sea Grove Avenue (North)      | Sea Grove Avenue (North) at Sea Grove Avenue/Selsmore Road    | 5          | 5               |
| Jct 5 - Selsmore Road                 | Selsmore Road at Sea Grove Avenue/Selsmore Road               | 41         | 39              |
| Jct 5 - Sea Grove Avenue (South)      | Sea Grove Avenue (South) at Sea Grove Avenue/Selsmore Road    | 41<br>9    | 8               |
|                                       | Newton Ln at Manor Road/Newton Lane                           |            |                 |
| Jct 7 - Newton Ln                     | -   | 12         | 8               |
| Jct 7 - north                         | north at Manor Road/Newton Lane                               | 46         | 53              |
| Jct 7 - south                         | south at Manor Road/Newton Lane                               | 12         | 15              |
| Jct 13 - beachlands west              | beachlands west at Beechlands Roundabout                      | 9          | 9               |
| Jct 13 - beachlands south             | beachlands south at Beechlands Roundabout                     | 3          | 6               |
| Jct 13 - beachlands east              | beachlands east at Beechlands Roundabout                      | 9          | 5               |
| Jct 13 - beachlands north             | beachlands north at Beechlands Roundabout                     | 5          | 3               |
| Jct 15 - north                        | north at Manor Road/St Mary's Road                            | 5          | -               |
| Jct 15 - south                        | south at Manor Road/St Mary's Road                            | 4          | 4               |
| Jct 15 - St Marys                     | St Marys at Manor Road/St Mary's Road                         | 8          | 9               |
| Jct 16 - north                        | north at Manor Road/Station Road                              | 68         | 69              |
| Jct 16 - Station                      | Station at Manor Road/Station Road                            | 21         | 24              |
| Jct 16 - south                        | south at Manor Road/Station Road                              | -          | -               |
| Jct 18 - Tournerbury                  | Tournerbury at Church Road/St Mary's Road                     | 12         | 15              |
| Jct 18 - north                        | north at Church Road/St Mary's Road                           | 43         | 36              |
| Jct 18 - St Marys                     | St Marys at Church Road/St Mary's Road                        | 12         | 10              |
| Jct 18 - south                        | south at Church Road/St Mary's Road                           | 5          | 4               |
| Jct 19 - Cherrywood                   | Cherrywood at Elm Grove/Cherrywood Gardens                    | 10         | 11              |
| Jct 19 - north                        | north at Elm Grove/Cherrywood Gardens                         | 93         | 79              |
| Jct 19 - south                        | south at Elm Grove/Cherrywood Gardens                         | 48         | 57              |
| Jct 1A - north                        | north at Northney Junction                                    | 307        | 322             |
| Jct 1A - south                        | south at Northney Junction                                    | 106        | 108             |
| Jct 1A - Northney Rd                  | Northney Rd at Northney Junction                              | 92         | 112             |
| Jct 2A - south                        | south at A3023/West Lane                                      | 5          | 9               |
| Jct 2A - north                        | north at A3023/West Lane                                      | 131        | 157             |
| Jct 2A - West Ln                      | West Ln at A3023/West Lane                                    | 14         | 18              |
| Jct 3A - tech park                    | tech park at Tech Park/Woodbury Road                          | 98         | 99              |
| Jct 3A - north                        | north at Tech Park/Woodbury Road                              | 66         | 21              |
| Jct 3A - south                        | south at Tech Park/Woodbury Road                              | 17         | 18              |
| Jct 4A - south                        | south at A3023/ Yew Tree Road                                 | 96         | 120             |
| Jct 4A - north                        | north at A3023/ Yew Tree Road                                 | 14         | 12              |
| Jct 4A - Yew Tree                     | Yew Tree at A3023/ Yew Tree Road                              | 12         | 15              |
| Jct 5A - Copse Ln                     | Copse Ln at A3023/Copse Lane                                  | 8          | 10              |
| Jct 5A - south                        | south at A3023/Copse Lane                                     | 30         | 30              |
| Jct 5A - north                        | north at A3023/Copse Lane                                     | 80         | 75              |
| Jct 6A - Church Rd                    | Church Rd at Mill Rythe Roundabout                            | 43         | 44              |
| Jct 6A - Manor Rd                     | Manor Rd at Mill Rythe Roundabout                             | 53         | 63              |
| Jct 6A - Havant Rd                    | Havant Rd at Mill Rythe Roundabout                            | 76         | 85              |
|                                       |   |            |                 |

Hayling Island Microsimulation Modelling

| Mitigation Testing Report | GB01T19D69_MIT_2 |       |
|---------------------------|------------------|-------|
| Tashing Demont            | 05/11/2010       | Page  |
| Testing Report            | 05/11/2019       | 30/41 |

## Table 16. Secondary AM M1a Average Max Queue Lengths (m)

|              |                            | AM Period   |       |               |               |                   |                  |                     |
|--------------|----------------------------|---|-------|---------------|---------------|-------------------|------------------|---------------------|
|              |                            | Movement  | M1a I | V1a Langstone | M1a NorthFold | M1a NorthGyratory | M1a NorthSignals | M1a Technology Park |
| Jct 1 - B21  | 199 Petersfield Road       | B2199 Petersfield Road at Park Road North Roundabout          | 177   | 177           | 177           | 177               | 176              | 177                 |
| Jct 1 - Elm  | nleigh Road                | Elmleigh Road at Park Road North Roundabout                   | 62    | 69            | 59            | 74                | 59               | 72                  |
| Jct 1 - Par  | k Road North               | Park Road North at Park Road North Roundabout                 | 73    | 63            | 60            | 60                | 67               | 64                  |
| Jct 1 - Nev  | w Road                     | New Road at Park Road North Roundabout                        | 158   | 159           | 158           | 158               | 159              | 158                 |
| Jct 2 - B21  | 149 Park Road (North)      | B2149 Park Road (North) at Park Road North/Elm Lane           | 134   | 134           | 142           | 135               | 140              | 133                 |
| Jct 2 - Elm  | Lane                       | Elm Lane at Park Road North/Elm Lane                          | 217   | 218           | 218           | 218               | 217              | 218                 |
| Jct 2 - B21  | 149 Park Road (South)      | B2149 Park Road (South) at Park Road North/Elm Lane           | 165   | 158           | 172           | 168               | 187              | 164                 |
| Jct 2 - Par  | k Way                      | Park Way at Park Road North/Elm Lane                          | 134   | 131           | 138           | 134               | 137              | 133                 |
| Jct 3 - B21  | 49 Park Road South (North) | B2149 Park Road South (North) at Park Road South/ Solent Road | 115   | 114           | 117           | 115               | 118              | 115                 |
| Jct 3 - B21  | 49 Park Road South (South) | B2149 Park Road South (South) at Park Road South/ Solent Road | 170   | 173           | 177           | 177               | 180              | 173                 |
| Jct 3 - Sole | ent                        | Solent at Park Road South/ Solent Road                        | 145   | 160           | 133           | 144               | 147              | 139                 |
| Jct 4 - B21  | 149 Park Road South        | B2149 Park Road South at Havant Bypass                        | 98    | 108           | 108           | 114               | 97               | 108                 |
| Jct 4 - A27  | 7 Havant Bypass (East)     | A27 Havant Bypass (East) at Havant Bypass                     | 79    | 81            | 85            | 82                | 81               | 77                  |
| Jct 4 - A30  | 023 Langstone Road         | A3023 Langstone Road at Havant Bypass                         | 66    | 70            | 69            | 77                | 68               | 98                  |
| Jct 4 - A27  | 7 Havant Bypass (West)     | A27 Havant Bypass (West) at Havant Bypass                     | 115   | 111           | 87            | 89                | 94               | 89                  |
| Jct 5 - Sea  | Grove Avenue (North)       | Sea Grove Avenue (North) at Sea Grove Avenue/Selsmore Road    | 5     | -             | 5             | 5                 | -                | -                   |
| Jct 5 - Sel  | smore Road                 | Selsmore Road at Sea Grove Avenue/Selsmore Road               | 59    | 66            | 61            | 66                | 72               | 79                  |
| Jct 5 - Sea  | Grove Avenue (South)       | Sea Grove Avenue (South) at Sea Grove Avenue/Selsmore Road    | 6     | 4             | 6             | 4                 | 4                | 4                   |
| Jct 7 - Nev  | wton Ln                    | Newton Ln at Manor Road/Newton Lane                           | 10    | 15            | 15            | 13                | 12               | 10                  |
| Jct 7 - nor  | th                         | north at Manor Road/Newton Lane                               | 7     | 9             | 9             | 7                 | 12               | 8                   |
| Jct 7 - sou  | ıth                        | south at Manor Road/Newton Lane                               | 49    | 52            | 59            | 49                | 59               | 44                  |
| Jct 13 - be  | eachlands west             | beachlands west at Beechlands Roundabout                      | 8     | 6             | 6             | 6                 | 10               | 5                   |
| Jct 13 - be  | eachlands south            | beachlands south at Beechlands Roundabout                     | 2     | 4             | 4             | 2                 | 3                | 7                   |
| Jct 13 - be  | eachlands east             | beachlands east at Beechlands Roundabout                      | 5     | 5             | 6             | 5                 | 5                | 8                   |
| Jct 13 - be  | eachlands north            | beachlands north at Beechlands Roundabout                     | 2     | 3             | 2             | 4                 | 2                | 2                   |
| Jct 15 - no  | orth                       | north at Manor Road/St Mary's Road                            | -     |               | -             | -                 | -                | -                   |
| Jct 15 - so  | uth                        | south at Manor Road/St Mary's Road                            | 6     | 4             | 7             | 4                 | 6                | 4                   |
| Jct 15 - St  | Marys                      | St Marys at Manor Road/St Mary's Road                         | 7     | 7             | 7             | 7                 | 9                | 7                   |
| Jct 16 - no  | orth                       | north at Manor Road/Station Road                              | 35    | 36            | 48            | 37                | 47               | 33                  |
| Jct 16 - Sta | ation                      | Station at Manor Road/Station Road                            | 25    | 23            | 19            | 21                | 29               | 20                  |
| Jct 16 - so  | outh                       | south at Manor Road/Station Road                              | -     | -             | -             | -                 | -                | -                   |
| Jct 18 - To  | ournerbury                 | Tournerbury at Church Road/St Mary's Road                     | 6     | 7             | 8             | 11                | 12               | 6                   |
| Jct 18 - no  | orth                       | north at Church Road/St Mary's Road                           | 34    | 22            | 15            | 19                | 21               | 22                  |
| Jct 18 - St  | Marys                      | St Marys at Church Road/St Mary's Road                        | 17    | 19            | 20            | 19                | 20               | 22                  |
| Jct 18 - so  | uth                        | south at Church Road/St Mary's Road                           | 1     | 1             | 2             | 1                 | 1                | 2                   |
| Jct 19 - Ch  | nerrywood                  | Cherrywood at Elm Grove/Cherrywood Gardens                    | 15    | 16            | 19            | 13                | 19               | 14                  |
| Jct 19 - no  | orth                       | north at Elm Grove/Cherrywood Gardens                         | 49    | 63            | 44            | 42                | 54               | 51                  |
| Jct 19 - so  | outh                       | south at Elm Grove/Cherrywood Gardens                         | 107   | 112           | 106           | 111               | 107              | 112                 |
| Jct 1A - no  | orth                       | north at Northney Junction                                    | 103   | 109           | 1             | 87                | 136              | 126                 |
| Jct 1A - so  | outh                       | south at Northney Junction                                    | 268   | 226           | 194           | 1                 | 268              | 299                 |
| Jct 1A - N   | orthney Rd                 | Northney Rd at Northney Junction                              | 162   | 116           | 77            | 87                | 63               | 171                 |
| Jct 2A - so  | outh                       | south at A3023/West Lane                                      | 30    | 28            | 25            | 25                | 317              | 190                 |
| Jct 2A - no  | orth                       | north at A3023/West Lane                                      | 141   | 154           | 122           | 157               | 247              | 299                 |
| Jct 2A - W   | /est Ln                    | West Ln at A3023/West Lane                                    | 81    | 92            | 73            | 82                | 184              | 60                  |
| Jct 3A - te  | ech park                   | tech park at Tech Park/Woodbury Road                          | 21    | 33            | 31            | 19                | 23               | 34                  |
| Jct 3A - no  | orth                       | north at Tech Park/Woodbury Road                              | 72    | 94            | 98            | 95                | 85               | 93                  |
| Jct 3A - so  | outh                       | south at Tech Park/Woodbury Road                              | 6     | 11            | 6             | 5                 | 3                | 24                  |
| Jct 4A - so  | outh                       | south at A3023/ Yew Tree Road                                 | 124   | 107           | 119           | 94                | 218              | 89                  |
| Jct 4A - no  | orth                       | north at A3023/ Yew Tree Road                                 | -     |               | -             | -                 | -                | -                   |
| Jct 4A - Ye  | ew Tree                    | Yew Tree at A3023/ Yew Tree Road                              | 4     | 10            | 5             | 8                 | 5                | 5                   |
| Jct 5A - Co  | opse Ln                    | Copse Ln at A3023/Copse Lane                                  | 7     | 13            | 8             | 8                 | 10               | 10                  |
| Jct 5A - so  | outh                       | south at A3023/Copse Lane                                     | 52    | 50            | 72            | 41                | 190              | 68                  |
| Jct 5A - no  | orth                       | north at A3023/Copse Lane                                     | 3     | 7             | -             | 4                 | 38               | 25                  |
| Jct 6A - Cł  | hurch Rd                   | Church Rd at Mill Rythe Roundabout                            | 92    | 95            | 78            | 107               | 74               | 96                  |
|              |                            |   | 228   | 267           | 204           | 267               | 201              | 200                 |
| JCL PA - IV  | lanor Rd                   | Manor Rd at Mill Rythe Roundabout                             | 228   | 267           | 201           | 267               | 261              | 208                 |

| Hayling Island Microsimulation Modelling |                  |       |
|--|------------------|-------|
| Mitigation Testing Report                | GB01T19D69_MIT_2 |       |
|  |                  | Page  |
| Testing Report                           | 05/11/2019       | 31/41 |

#### Table 17. Secondary IP M1a Average Max Queue Lengths (m)

|   | Table 17. Secondary IP M1a Ave  | erage      | Max Qu     | ieue Lengt | ths (m)    |            |                     |
|---|---|------------|------------|------------|------------|------------|---------------------|
|   | IP Period   |            |            |            |            |            |                     |
|   | Movement  |            | -          |            |            |            | M1a Technology Park |
| Jct 1 - B2199 Petersfield Road                            | B2199 Petersfield Road at Park Road North Roundabout  | 175        | 174        | 175        | 175        | 175        | 174                 |
| Jct 1 - Elmleigh Road                                     | Elmleigh Road at Park Road North Roundabout   | 187        | 187        | 188        | 188        | 188        | 188                 |
| Jct 1 - Park Road North                                   | Park Road North at Park Road North Roundabout   | 82         | 85         | 87         | 80         | 83         | 88                  |
| Jct 1 - New Road  | New Road at Park Road North Roundabout  | 134        | 135        | 139        | 127        | 121        | 136                 |
| Jct 2 - B2149 Park Road (North)                           | B2149 Park Road (North) at Park Road North/Elm Lane   | 200        | 190        | 190        | 189        | 195        | 191                 |
| Jct 2 - Elm Lane  | Elm Lane at Park Road North/Elm Lane  | 216        | 216        | 217        | 216        | 218        | 217                 |
| Jct 2 - B2149 Park Road (South)                           | B2149 Park Road (South) at Park Road North/Elm Lane   | 177        | 168        | 171        | 165        | 162        | 173                 |
| Jct 2 - Park Way<br>Jct 3 - B2149 Park Road South (North) | Park Way at Park Road North/Elm Lane<br>B2149 Park Road South (North) at Park Road South/ Solent Road | 144        | 142<br>117 | 144<br>117 | 144<br>118 | 144        | 143<br>117          |
| . ,   |   | 116<br>142 | 117        |            | 118        | 118<br>130 | 117                 |
| Jct 3 - B2149 Park Road South (South)<br>Jct 3 - Solent   | B2149 Park Road South (South) at Park Road South/ Solent Road   | 210        | 210        | 134<br>210 | 209        | 209        | 210                 |
| Jct 3 - Solent<br>Jct 4 - B2149 Park Road South           | Solent at Park Road South/ Solent Road  | 210<br>119 | 121        | 126        | 209        | 125        | 120                 |
| Jct 4 - A27 Havant Bypass (East)                          | B2149 Park Road South at Havant Bypass<br>A27 Havant Bypass (East) at Havant Bypass                   | 81         | 81         | 76         | 76         | 77         | 77                  |
| <i></i>   |   | 81<br>107  | 81<br>99   | 115        | 102        | 111        | 169                 |
| Jct 4 - A3023 Langstone Road                              | A3023 Langstone Road at Havant Bypass   | 107        | 99<br>136  | 115        | 102        | 111        | 169                 |
| Jct 4 - A27 Havant Bypass (West)                          | A27 Havant Bypass (West) at Havant Bypass   | 5          |            | 135        | 139        | 154        | 141                 |
| Jct 5 - Sea Grove Avenue (North)                          | Sea Grove Avenue (North) at Sea Grove Avenue/Selsmore Road  |            | 6          |            |            |            |                     |
| Jct 5 - Selsmore Road                                     | Selsmore Road at Sea Grove Avenue/Selsmore Road   | 48         | 49         | 51         | 51         | 50         | 49                  |
| Jct 5 - Sea Grove Avenue (South)                          | Sea Grove Avenue (South) at Sea Grove Avenue/Selsmore Road  | 10         | 9          | 8          | 8          | 9          | 8                   |
| Jct 7 - Newton Ln   | Newton Ln at Manor Road/Newton Lane   | 16         | 11         | 12         | 15<br>7    | 16         | 16                  |
| Jct 7 - north   | north at Manor Road/Newton Lane   | 7          | 4          | 7          |            | 3          | 7                   |
| Jct 7 - south   | south at Manor Road/Newton Lane   | 56         | 58         | 58         | 60         | 52         | 58                  |
| Jct 13 - beachlands west                                  | beachlands west at Beechlands Roundabout  | 14         | 11         | 12         | 14         | 14         | 13                  |
| Jct 13 - beachlands south                                 | beachlands south at Beechlands Roundabout   | 7          | 9          | 10         | 8          | 5          | 13                  |
| Jct 13 - beachlands east                                  | beachlands east at Beechlands Roundabout  | 10         | 11         | 11         | 9          | 8          | 8                   |
| Jct 13 - beachlands north                                 | beachlands north at Beechlands Roundabout   | 6          | 6          | 7          | 6          | 6          | 4                   |
| Jct 15 - north  | north at Manor Road/St Mary's Road  | 12         | 3          | 6          | 6          | 6          | -                   |
| Jct 15 - south  | south at Manor Road/St Mary's Road  | 5          | 10         | 6          | 5          | 5          | 7                   |
| Jct 15 - St Marys   | St Marys at Manor Road/St Mary's Road   | 15         | 14         | 12         | 11         | 10         | 12                  |
| Jct 16 - north  | north at Manor Road/Station Road  | 84         | 82         | 102        | 91         | 93         | 100                 |
| Jct 16 - Station  | Station at Manor Road/Station Road  | 31         | 37         | 37         | 30         | 33         | 31                  |
| Jct 16 - south  | south at Manor Road/Station Road  | 3          | -          | 2          | -          | -          | 11                  |
| Jct 18 - Tournerbury                                      | Tournerbury at Church Road/St Mary's Road   | 13         | 11         | 9          | 10         | 11         | 11                  |
| Jct 18 - north  | north at Church Road/St Mary's Road   | 28         | 44         | 31         | 44         | 30         | 54                  |
| Jct 18 - St Marys   | St Marys at Church Road/St Mary's Road  | 10         | 11         | 12         | 13         | 12         | 10                  |
| Jct 18 - south  | south at Church Road/St Mary's Road   | 3          | 6          | 2          | 2          | 4          | 3                   |
| Jct 19 - Cherrywood                                       | Cherrywood at Elm Grove/Cherrywood Gardens  | 13         | 17         | 12         | 14         | 12         | 12                  |
| Jct 19 - north  | north at Elm Grove/Cherrywood Gardens   | 89         | 79         | 74         | 74         | 74         | 81                  |
| Jct 19 - south  | south at Elm Grove/Cherrywood Gardens   | 107        | 95         | 104        | 101        | 98         | 104                 |
| Jct 1A - north  | north at Northney Junction  | 123        | 122        | 6          | 20         | 194        | 125                 |
| Jct 1A - south  | south at Northney Junction  | 121        | 104        | 3          | -          | 166        | 125                 |
| Jct 1A - Northney Rd                                      | Northney Rd at Northney Junction  | 31         | 32         | 12         | 20         | 63         | 33                  |
| Jct 2A - south  | south at A3023/West Lane  | 5          | 7          | 8          | 8          | 7          | 8                   |
| Jct 2A - north  | north at A3023/West Lane  | 116        | 117        | 99         | 99         | 116        | 117                 |
| Jct 2A - West Ln  | West Ln at A3023/West Lane  | 22         | 19         | 17         | 17         | 21         | 22                  |
| Jct 3A - tech park  | tech park at Tech Park/Woodbury Road  | 34         | 34         | 30         | 36         | 38         | 52                  |
| Jct 3A - north  | north at Tech Park/Woodbury Road  | 32         | 12         | 31         | 30         | 34         | 33                  |
| Jct 3A - south  | south at Tech Park/Woodbury Road  | 6          | 4          | 4          | 4          | 3          | 50                  |
| Jct 4A - south  | south at A3023/ Yew Tree Road   | 81         | 82         | 62         | 75         | 105        | 103                 |
| Jct 4A - north  | north at A3023/ Yew Tree Road   | -          | 4          | -          | -          | -          | -                   |
| Jct 4A - Yew Tree   | Yew Tree at A3023/ Yew Tree Road  | 10         | 9          | 9          | 8          | 10         | 8                   |
| Jct 5A - Copse Ln   | Copse Ln at A3023/Copse Lane  | 10         | 10         | 12         | 9          | 11         | 12                  |
| Jct 5A - south  | south at A3023/Copse Lane   | 35         | 37         | 35         | 32         | 52         | 41                  |
| Jct 5A - north  | north at A3023/Copse Lane   | 9          | 18         | 7          | 9          | 24         | 16                  |
| Jct 6A - Church Rd  | Church Rd at Mill Rythe Roundabout  | 52         | 47         | 44         | 45         | 45         | 45                  |
| Jct 6A - Manor Rd   | Manor Rd at Mill Rythe Roundabout   | 92         | 94         | 90         | 87         | 89         | 94                  |
| Jct 6A - Havant Rd  | Havant Rd at Mill Rythe Roundabout  | 55         | 73         | 56         | 44         | 57         | 60                  |

| Hayling Island Microsimulation Modelling |                  |       |
|--|------------------|-------|
| Mitigation Testing Report                | GB01T19D69_MIT_2 |       |
|  | 05/44/2040       | Page  |
| Testing Report                           | 05/11/2019       | 32/41 |

### Table 18. Secondary PM M1a Average Max Queue Lengths (m)

|                                       | Table 18. Secondary PM M1a Av                                 | /era | ge Max Q | ueue Leng | ths (m) |     |                     |
|---------------------------------------|---|------|----------|-----------|---------|-----|---------------------|
|                                       | PM Period   |      |          |           |         |     |                     |
|                                       | Movement  |      | -        |           |         |     | M1a Technology Park |
| Jct 1 - B2199 Petersfield Road        | B2199 Petersfield Road at Park Road North Roundabout          | 149  | 155      | 148       | 152     | 156 | 165                 |
| Jct 1 - Elmleigh Road                 | Elmleigh Road at Park Road North Roundabout                   | 188  | 187      | 187       | 186     | 187 | 187                 |
| Jct 1 - Park Road North               | Park Road North at Park Road North Roundabout                 | 178  | 160      | 166       | 165     | 165 | 178                 |
| Jct 1 - New Road                      | New Road at Park Road North Roundabout                        | 143  | 142      | 154       | 135     | 153 | 146                 |
| Jct 2 - B2149 Park Road (North)       | B2149 Park Road (North) at Park Road North/Elm Lane           | 141  | 141      | 146       | 142     | 135 | 141                 |
| Jct 2 - Elm Lane                      | Elm Lane at Park Road North/Elm Lane                          | 208  | 206      | 209       | 211     | 210 | 209                 |
| Jct 2 - B2149 Park Road (South)       | B2149 Park Road (South) at Park Road North/Elm Lane           | 202  | 199      | 193       | 212     | 196 | 201                 |
| Jct 2 - Park Way                      | Park Way at Park Road North/Elm Lane                          | 144  | 144      | 144       | 145     | 145 | 144                 |
| Jct 3 - B2149 Park Road South (North) | B2149 Park Road South (North) at Park Road South/ Solent Road | 96   | 97       | 97        | 92      | 95  | 96                  |
| Jct 3 - B2149 Park Road South (South) | B2149 Park Road South (South) at Park Road South/ Solent Road | 90   | 92       | 93        | 94      | 92  | 90                  |
| Jct 3 - Solent                        | Solent at Park Road South/ Solent Road                        | 208  | 208      | 208       | 209     | 207 | 207                 |
| Jct 4 - B2149 Park Road South         | B2149 Park Road South at Havant Bypass                        | 156  | 149      | 152       | 150     | 159 | 155                 |
| Jct 4 - A27 Havant Bypass (East)      | A27 Havant Bypass (East) at Havant Bypass                     | 132  | 152      | 130       | 132     | 118 | 146                 |
| Jct 4 - A3023 Langstone Road          | A3023 Langstone Road at Havant Bypass                         | 122  | 120      | 120       | 116     | 121 | 157                 |
| Jct 4 - A27 Havant Bypass (West)      | A27 Havant Bypass (West) at Havant Bypass                     | 95   | 95       | 98        | 94      | 91  | 95                  |
| Jct 5 - Sea Grove Avenue (North)      | Sea Grove Avenue (North) at Sea Grove Avenue/Selsmore Road    | 5    | 4        | 5         | 5       | 5   | 5                   |
| Jct 5 - Selsmore Road                 | Selsmore Road at Sea Grove Avenue/Selsmore Road               | 38   | 41       | 42        | 41      | 39  | 40                  |
| Jct 5 - Sea Grove Avenue (South)      | Sea Grove Avenue (South) at Sea Grove Avenue/Selsmore Road    | 9    | 13       | 9         | 10      | 7   | 9                   |
| Jct 7 - Newton Ln                     | Newton Ln at Manor Road/Newton Lane                           | 11   | 11       | 13        | 8       | 8   | 7                   |
| Jct 7 - north                         | north at Manor Road/Newton Lane                               | 3    | 3        | 3         | 6       | 2   | 3                   |
| Jct 7 - south                         | south at Manor Road/Newton Lane                               | 34   | 43       | 44        | 34      | 42  | 33                  |
| Jct 13 - beachlands west              | beachlands west at Beechlands Roundabout                      | 6    | 11       | 10        | 12      | 12  | 5                   |
| Jct 13 - beachlands south             | beachlands south at Beechlands Roundabout                     | 6    | 5        | 8         | 4       | 10  | 7                   |
| Jct 13 - beachlands east              | beachlands east at Beechlands Roundabout                      | 7    | 5        | 4         | 5       | 5   | 6                   |
| Jct 13 - beachlands north             | beachlands north at Beechlands Roundabout                     | 4    | 3        | 5         | 5       | 6   | 4                   |
| Jct 15 - north                        | north at Manor Road/St Mary's Road                            | 8    | 4        | -         | 3       | -   | -                   |
| Jct 15 - south                        | south at Manor Road/St Mary's Road                            | 2    | 4        | 2         | 4       | 6   | 5                   |
| Jct 15 - St Marys                     | St Marys at Manor Road/St Mary's Road                         | 8    | 13       | 7         | 6       | 7   | 8                   |
| Jct 16 - north                        | north at Manor Road/Station Road                              | 66   | 91       | 71        | 61      | 63  | 93                  |
| Jct 16 - Station                      | Station at Manor Road/Station Road                            | 19   | 27       | 22        | 24      | 24  | 18                  |
| Jct 16 - south                        | south at Manor Road/Station Road                              | -    | -        | -         | -       | -   | -                   |
| Jct 18 - Tournerbury                  | Tournerbury at Church Road/St Mary's Road                     | 12   | 15       | 11        | 14      | 12  | 14                  |
| Jct 18 - north                        | north at Church Road/St Mary's Road                           | 30   | 39       | 21        | 42      | 42  | 55                  |
| Jct 18 - St Marys                     | St Marys at Church Road/St Mary's Road                        | 9    | 12       | 11        | 10      | 12  | 11                  |
| Jct 18 - south                        | south at Church Road/St Mary's Road                           | 3    | 6        | 6         | 3       | 5   | 3                   |
| Jct 19 - Cherrywood                   | Cherrywood at Elm Grove/Cherrywood Gardens                    | 15   | 11       | 11        | 13      | 12  | 11                  |
| Jct 19 - north                        | north at Elm Grove/Cherrywood Gardens                         | 84   | 84       | 85        | 85      | 90  | 80                  |
| Jct 19 - south                        | south at Elm Grove/Cherrywood Gardens                         | 93   | 83       | 88        | 91      | 96  | 91                  |
| Jct 1A - north                        | north at Northney Junction                                    | 140  | 145      | 8         | 20      | 241 | 143                 |
| Jct 1A - south                        | south at Northney Junction                                    | 83   | 73       | -         | 1       | 188 | 72                  |
| Jct 1A - Northney Rd                  | Northney Rd at Northney Junction                              | 45   | 48       | 12        | 20      | 59  | 51                  |
| Jct 2A - south                        | south at A3023/West Lane                                      | 4    | 3        | 3         | 5       | 5   | 4                   |
| Jct 2A - north                        | north at A3023/West Lane                                      | 106  | 107      | 111       | 108     | 108 | 130                 |
| Jct 2A - West Ln                      | West Ln at A3023/West Lane                                    | 11   | 14       | 13        | 12      | 13  | 14                  |
| Jct 3A - tech park                    | tech park at Tech Park/Woodbury Road                          | 84   | 73       | 79        | 78      | 78  | 106                 |
| Jct 3A - north                        | north at Tech Park/Woodbury Road                              | 68   | 14       | 62        | 60      | 59  | 43                  |
| Jct 3A - south                        | south at Tech Park/Woodbury Road                              | 8    | 6        | 9         | 7       | 10  | 39                  |
| Jct 4A - south                        | south at A3023/ Yew Tree Road                                 | 81   | 113      | 70        | 80      | 95  | 86                  |
| Jct 4A - north                        | north at A3023/ Yew Tree Road                                 | 4    | -        | 2         | -       | -   | 4                   |
| Jct 4A - Yew Tree                     | Yew Tree at A3023/ Yew Tree Road                              | 11   | 12       | 10        | 10      | 9   | 9                   |
| Jct 5A - Copse Ln                     | Copse Ln at A3023/Copse Lane                                  | 10   | 9        | 8         | 11      | 9   | 10                  |
| Jct 5A - south                        | south at A3023/Copse Lane                                     | 43   | 39       | 48        | 38      | 41  | 34                  |
| Jct 5A - north                        | north at A3023/Copse Lane                                     | 21   | 21       | 11        | 9       | 16  | 22                  |
| Jct 6A - Church Rd                    | Church Rd at Mill Rythe Roundabout                            | 45   | 45       | 44        | 44      | 44  | 44                  |
| Jct 6A - Manor Rd                     | Manor Rd at Mill Rythe Roundabout                             | 50   | 61       | 49        | 47      | 56  | 50                  |
| Jct 6A - Havant Rd                    | Havant Rd at Mill Rythe Roundabout                            | 61   | 61       | 66        | 61      | 67  | 60                  |
|                                       |   |      | -        |           |         |     |                     |

| Hayling Island Microsimulation Modelling |                  |       |
|--|------------------|-------|
| Mitigation Testing Report                | GB01T19D69_MIT_2 |       |
|  |                  | Page  |
| Testing Report                           | 05/11/2019       | 33/41 |

#### Table 19. Combination AM Do Minimum Average Max Queue Lengths (m)

|                                       | AM Period   |        |                           |
|---------------------------------------|---|--------|---------------------------|
|                                       | Movement  | Do Min | DoMin+ West+Fold+Langston |
| Jct 1 - B2199 Petersfield Road        | B2199 Petersfield Road at Park Road North Roundabout          | 176    | 177                       |
| Jct 1 - Elmleigh Road                 | Elmleigh Road at Park Road North Roundabout                   | 145    | 66                        |
| Jct 1 - Park Road North               | Park Road North at Park Road North Roundabout                 | 69     | 65                        |
| Jct 1 - New Road                      | New Road at Park Road North Roundabout                        | 158    | 158                       |
| Jct 2 - B2149 Park Road (North)       | B2149 Park Road (North) at Park Road North/Elm Lane           | 352    | 262                       |
| Jct 2 - Elm Lane                      | Elm Lane at Park Road North/Elm Lane                          | 219    | 217                       |
| Jct 2 - B2149 Park Road (South)       | B2149 Park Road (South) at Park Road North/Elm Lane           | 163    | 166                       |
| Jct 2 - Park Way                      | Park Way at Park Road North/Elm Lane                          | 137    | 130                       |
| Jct 3 - B2149 Park Road South (North) | B2149 Park Road South (North) at Park Road South/ Solent Road | 373    | 301                       |
| Jct 3 - B2149 Park Road South (South) | B2149 Park Road South (South) at Park Road South/ Solent Road | 178    | 180                       |
| Jct 3 - Solent                        | Solent at Park Road South/ Solent Road                        | 212    | 209                       |
| Jct 4 - B2149 Park Road South         | B2149 Park Road South at Havant Bypass                        | 239    | 217                       |
| Jct 4 - A27 Havant Bypass (East)      | A27 Havant Bypass (East) at Havant Bypass                     | 224    | 125                       |
| Jct 4 - A3023 Langstone Road          | A3023 Langstone Road at Havant Bypass                         | 178    | 152                       |
| Jct 4 - A27 Havant Bypass (West)      | A27 Havant Bypass (West) at Havant Bypass                     | 483    | 352                       |
| Jct 5 - Sea Grove Avenue (North)      | Sea Grove Avenue (North) at Sea Grove Avenue/Selsmore Road    |        | 5                         |
| Jct 5 - Selsmore Road                 |   | - 64   | 70                        |
|                                       | Selsmore Road at Sea Grove Avenue/Selsmore Road               |        | 4                         |
| Jct 5 - Sea Grove Avenue (South)      | Sea Grove Avenue (South) at Sea Grove Avenue/Selsmore Road    | 4      |                           |
| Jct 7 - Newton Ln                     | Newton Ln at Manor Road/Newton Lane                           | 8      | 13                        |
| Jct 7 - north                         | north at Manor Road/Newton Lane                               | 29     | 29                        |
| Jct 7 - south                         | south at Manor Road/Newton Lane                               | 36     | 25                        |
| Jct 13 - beachlands west              | beachlands west at Beechlands Roundabout                      | 6      | 7                         |
| Jct 13 - beachlands south             | beachlands south at Beechlands Roundabout                     | 2      | 3                         |
| Jct 13 - beachlands east              | beachlands east at Beechlands Roundabout                      | 8      | 7                         |
| Jct 13 - beachlands north             | beachlands north at Beechlands Roundabout                     | 4      | 2                         |
| Jct 15 - north                        | north at Manor Road/St Mary's Road                            | 4      | -                         |
| Jct 15 - south                        | south at Manor Road/St Mary's Road                            | 2      | 3                         |
| Jct 15 - St Marys                     | St Marys at Manor Road/St Mary's Road                         | 7      | 7                         |
| Jct 16 - north                        | north at Manor Road/Station Road                              | 56     | 48                        |
| Jct 16 - Station                      | Station at Manor Road/Station Road                            | 30     | 26                        |
| Jct 16 - south                        | south at Manor Road/Station Road                              | -      | -                         |
| Jct 18 - Tournerbury                  | Tournerbury at Church Road/St Mary's Road                     | 10     | 9                         |
| Jct 18 - north                        | north at Church Road/St Mary's Road                           | 19     | 24                        |
| Jct 18 - St Marys                     | St Marys at Church Road/St Mary's Road                        | 17     | 15                        |
| Jct 18 - south                        | south at Church Road/St Mary's Road                           | 2      | 2                         |
| Jct 19 - Cherrywood                   | Cherrywood at Elm Grove/Cherrywood Gardens                    | 16     | 12                        |
| Jct 19 - north                        | north at Elm Grove/Cherrywood Gardens                         | 27     | 48                        |
| Jct 19 - south                        | south at Elm Grove/Cherrywood Gardens                         | 72     | 110                       |
| Jct 1A - north                        | north at Northney Junction                                    | 120    | 4                         |
| Jct 1A - south                        | south at Northney Junction                                    | 277    | 196                       |
| Jct 1A - Northney Rd                  | Northney Rd at Northney Junction                              | 171    | 87                        |
| Jct 2A - south                        | south at A3023/West Lane                                      | 238    | 186                       |
| Jct 2A - north                        | north at A3023/West Lane                                      | 264    | 31                        |
| Jct 2A - West Ln                      | West Ln at A3023/West Lane                                    | 105    | 68                        |
| Jct 3A - tech park                    | tech park at Tech Park/Woodbury Road                          | 39     | 51                        |
| Jct 3A - north                        | north at Tech Park/Woodbury Road                              |        | 103                       |
|                                       | · · ·   | 105    |                           |
| Jct 3A - south                        | south at Tech Park/Woodbury Road                              | 168    | 58                        |
| Jct 4A - south                        | south at A3023/ Yew Tree Road                                 | 189    | 174                       |
| Jct 4A - north                        | north at A3023/ Yew Tree Road                                 | -      | 4                         |
| Jct 4A - Yew Tree                     | Yew Tree at A3023/ Yew Tree Road                              | 6      | 11                        |
| Jct 5A - Copse Ln                     | Copse Ln at A3023/Copse Lane                                  | 11     | 9                         |
| Jct 5A - south                        | south at A3023/Copse Lane                                     | 90     | 131                       |
| Jct 5A - north                        | north at A3023/Copse Lane                                     | 42     | 39                        |
| Jct 6A - Church Rd                    | Church Rd at Mill Rythe Roundabout                            | 108    | 93                        |
| Jct 6A - Manor Rd                     | Manor Rd at Mill Rythe Roundabout                             | 368    | 254                       |
| Jct 6A - Havant Rd                    | Havant Rd at Mill Rythe Roundabout                            | 34     | 43                        |

| Hayling Island Microsimulation Modelling |                  |       |
|--|------------------|-------|
| Mitigation Testing Report                | GB01T19D69_MIT_2 |       |
|  | 05/11/2010       | Page  |
| Testing Report                           | 05/11/2019       | 34/41 |

#### Table 20. Combination IP Do Minimum Average Max Queue Lengths (m)

|   | IP Period   |          |                            |
|---|---|----------|----------------------------|
|   | Movement  | Do Min   | DoMin+ West+Fold+Langstone |
| Jct 1 - B2199 Petersfield Road                        | B2199 Petersfield Road at Park Road North Roundabout          | 176      | 174                        |
| Jct 1 - Elmleigh Road                                 | Elmleigh Road at Park Road North Roundabout                   | 187      | 188                        |
| Jct 1 - Park Road North                               | Park Road North at Park Road North Roundabout                 | 89       | 89                         |
| Jct 1 - New Road                                      | New Road at Park Road North Roundabout                        | 138      | 132                        |
| Jct 2 - B2149 Park Road (North)                       | B2149 Park Road (North) at Park Road North/Elm Lane           | 192      | 199                        |
| Jct 2 - Elm Lane                                      | Elm Lane at Park Road North/Elm Lane                          | 217      | 217                        |
| Jct 2 - B2149 Park Road (South)                       | B2149 Park Road (South) at Park Road North/Elm Lane           | 181      | 171                        |
| Jct 2 - Park Way                                      | Park Way at Park Road North/Elm Lane                          | 144      | 144                        |
| Jct 3 - B2149 Park Road South (North)                 | B2149 Park Road South (North) at Park Road South/ Solent Road | 118      | 117                        |
| Jct 3 - B2149 Park Road South (South)                 | B2149 Park Road South (South) at Park Road South/ Solent Road | 140      | 136                        |
| Jct 3 - Solent  | Solent at Park Road South/ Solent Road                        | 210      | 209                        |
| Jct 4 - B2149 Park Road South                         | B2149 Park Road South at Havant Bypass                        | 119      | 127                        |
| Jct 4 - A27 Havant Bypass (East)                      | A27 Havant Bypass (East) at Havant Bypass                     | 79       | 79                         |
| Jct 4 - A3023 Langstone Road                          | A3023 Langstone Road at Havant Bypass                         | 115      | 132                        |
| Jct 4 - A27 Havant Bypass (West)                      | A27 Havant Bypass (West) at Havant Bypass                     | 135      | 140                        |
| Jct 5 - Sea Grove Avenue (North)                      | Sea Grove Avenue (North) at Sea Grove Avenue/Selsmore Road    | 5        | 6                          |
| Jct 5 - Selsmore Road                                 | Selsmore Road at Sea Grove Avenue/Selsmore Road               | 52       | 53                         |
| Jct 5 - Sea Grove Avenue (South)                      | Sea Grove Avenue (South) at Sea Grove Avenue/Selsmore Road    | 9        | 8                          |
| Jct 7 - Newton Ln                                     | Newton Ln at Manor Road/Newton Lane                           | 14       | 18                         |
| Jct 7 - north   | north at Manor Road/Newton Lane                               | 55       | 63                         |
| Jct 7 - south   | south at Manor Road/Newton Lane                               | 29       | 35                         |
| Jct 13 - beachlands west                              | beachlands west at Beechlands Roundabout                      | 29<br>10 | 55<br>14                   |
| Jct 13 - beachlands south                             | beachlands south at Beechlands Roundabout                     | 6        | 9                          |
|   | beachlands east at Beechlands Roundabout                      | 7        | 9                          |
| Jct 13 - beachlands east<br>Jct 13 - beachlands north | beachlands north at Beechlands Roundabout                     |          | 9<br>4                     |
|   |   | 6        |                            |
| Jct 15 - north  | north at Manor Road/St Mary's Road                            | 6        | 6                          |
| Jct 15 - south  | south at Manor Road/St Mary's Road                            | 4        | 4                          |
| Jct 15 - St Marys                                     | St Marys at Manor Road/St Mary's Road                         | 15       | 16                         |
| Jct 16 - north  | north at Manor Road/Station Road                              | 106      | 82                         |
| Jct 16 - Station                                      | Station at Manor Road/Station Road                            | 31       | 38                         |
| Jct 16 - south  | south at Manor Road/Station Road                              | 6        | 5                          |
| Jct 18 - Tournerbury                                  | Tournerbury at Church Road/St Mary's Road                     | 12       | 9                          |
| Jct 18 - north  | north at Church Road/St Mary's Road                           | 23       | 33                         |
| Jct 18 - St Marys                                     | St Marys at Church Road/St Mary's Road                        | 11       | 11                         |
| Jct 18 - south  | south at Church Road/St Mary's Road                           | 4        | 3                          |
| Jct 19 - Cherrywood                                   | Cherrywood at Elm Grove/Cherrywood Gardens                    | 14       | 17                         |
| Jct 19 - north  | north at Elm Grove/Cherrywood Gardens                         | 89       | 88                         |
| Jct 19 - south  | south at Elm Grove/Cherrywood Gardens                         | 73       | 112                        |
| Jct 1A - north  | north at Northney Junction                                    | 122      | 4                          |
| Jct 1A - south  | south at Northney Junction                                    | 130      | 3                          |
| Jct 1A - Northney Rd                                  | Northney Rd at Northney Junction                              | 45       | 13                         |
| Jct 2A - south  | south at A3023/West Lane                                      | 7        | 93                         |
| Jct 2A - north  | north at A3023/West Lane                                      | 170      | 37                         |
| Jct 2A - West Ln                                      | West Ln at A3023/West Lane                                    | 28       | 30                         |
| Jct 3A - tech park                                    | tech park at Tech Park/Woodbury Road                          | 38       | 42                         |
| Jct 3A - north  | north at Tech Park/Woodbury Road                              | 29       | 25                         |
| Jct 3A - south  | south at Tech Park/Woodbury Road                              | 6        | 27                         |
| Jct 4A - south  | south at A3023/ Yew Tree Road                                 | 132      | 154                        |
| Jct 4A - north  | north at A3023/ Yew Tree Road                                 | 8        | 17                         |
| Jct 4A - Yew Tree                                     | Yew Tree at A3023/ Yew Tree Road                              | 8        | 9                          |
| Jct 5A - Copse Ln                                     | Copse Ln at A3023/Copse Lane                                  | 10       | 9                          |
| Jct 5A - south  | south at A3023/Copse Lane                                     | 62       | 60                         |
| Jct 5A - north  | north at A3023/Copse Lane                                     | 80       | 92                         |
| Jct 6A - Church Rd                                    | Church Rd at Mill Rythe Roundabout                            | 45       | 61                         |
| Jct 6A - Manor Rd                                     | Manor Rd at Mill Rythe Roundabout                             | 102      | 148                        |
| Ict 6A - Manor Rd                                     |   |          |                            |

| Hayling Island Microsimulation Modelling |                  |       |
|--|------------------|-------|
| Mitigation Testing Report                | GB01T19D69_MIT_2 |       |
|  | 05/11/2010       | Page  |
| Testing Report                           | 05/11/2019       | 35/41 |

#### Table 21. Combination PM Do Minimum Average Max Queue Lengths (m)

|   | PM Period   |          |                            |
|---|---|----------|----------------------------|
|   | Movement  | Do Min   | DoMin+ West+Fold+Langstone |
| Jct 1 - B2199 Petersfield Road                        | B2199 Petersfield Road at Park Road North Roundabout          | 150      | 152                        |
| Jct 1 - Elmleigh Road                                 | Elmleigh Road at Park Road North Roundabout                   | 187      | 186                        |
| Jct 1 - Park Road North                               | Park Road North at Park Road North Roundabout                 | 179      | 210                        |
| Jct 1 - New Road                                      | New Road at Park Road North Roundabout                        | 148      | 150                        |
| Jct 2 - B2149 Park Road (North)                       | B2149 Park Road (North) at Park Road North/Elm Lane           | 134      | 138                        |
| Jct 2 - Elm Lane                                      | Elm Lane at Park Road North/Elm Lane                          | 208      | 210                        |
| Jct 2 - B2149 Park Road (South)                       | B2149 Park Road (South) at Park Road North/Elm Lane           | 193      | 196                        |
| Jct 2 - Park Way                                      | Park Way at Park Road North/Elm Lane                          | 144      | 144                        |
| Jct 3 - B2149 Park Road South (North)                 | B2149 Park Road South (North) at Park Road South/ Solent Road | 101      | 93                         |
| Jct 3 - B2149 Park Road South (South)                 | B2149 Park Road South (South) at Park Road South/ Solent Road | 91       | 99                         |
| Jct 3 - Solent  | Solent at Park Road South/ Solent Road                        | 208      | 209                        |
| Jct 4 - B2149 Park Road South                         | B2149 Park Road South at Havant Bypass                        | 154      | 153                        |
| Jct 4 - A27 Havant Bypass (East)                      | A27 Havant Bypass (East) at Havant Bypass                     | 126      | 140                        |
| Jct 4 - A3023 Langstone Road                          | A3023 Langstone Road at Havant Bypass                         | 130      | 130                        |
| Jct 4 - A27 Havant Bypass (West)                      | A27 Havant Bypass (West) at Havant Bypass                     | 95       | 95                         |
| Jct 5 - Sea Grove Avenue (North)                      | Sea Grove Avenue (North) at Sea Grove Avenue/Selsmore Road    | 5        | -                          |
| Jct 5 - Selsmore Road                                 | Selsmore Road at Sea Grove Avenue/Selsmore Road               | 41       | 43                         |
|   | -   | 41<br>9  | 43                         |
| Jct 5 - Sea Grove Avenue (South)<br>Jct 7 - Newton Ln | Sea Grove Avenue (South) at Sea Grove Avenue/Selsmore Road    |          |                            |
|   | Newton Ln at Manor Road/Newton Lane                           | 12       | 11                         |
| Jct 7 - north   | north at Manor Road/Newton Lane                               | 46       | 55                         |
| Jct 7 - south   | south at Manor Road/Newton Lane                               | 12       | 14                         |
| Jct 13 - beachlands west                              | beachlands west at Beechlands Roundabout                      | 9        | 6                          |
| Jct 13 - beachlands south                             | beachlands south at Beechlands Roundabout                     | 3        | 5                          |
| Jct 13 - beachlands east                              | beachlands east at Beechlands Roundabout                      | 9        | 6                          |
| Jct 13 - beachlands north                             | beachlands north at Beechlands Roundabout                     | 5        | 4                          |
| Jct 15 - north  | north at Manor Road/St Mary's Road                            | 5        | 2                          |
| Jct 15 - south  | south at Manor Road/St Mary's Road                            | 4        | 2                          |
| Jct 15 - St Marys                                     | St Marys at Manor Road/St Mary's Road                         | 8        | 6                          |
| Jct 16 - north  | north at Manor Road/Station Road                              | 68       | 86                         |
| Jct 16 - Station                                      | Station at Manor Road/Station Road                            | 21       | 24                         |
| Jct 16 - south  | south at Manor Road/Station Road                              | -        | -                          |
| Jct 18 - Tournerbury                                  | Tournerbury at Church Road/St Mary's Road                     | 12       | 16                         |
| Jct 18 - north  | north at Church Road/St Mary's Road                           | 43       | 31                         |
| Jct 18 - St Marys                                     | St Marys at Church Road/St Mary's Road                        | 12       | 10                         |
| Jct 18 - south  | south at Church Road/St Mary's Road                           | 5        | 4                          |
| Jct 19 - Cherrywood                                   | Cherrywood at Elm Grove/Cherrywood Gardens                    | 10       | 14                         |
| Jct 19 - north  | north at Elm Grove/Cherrywood Gardens                         | 93       | 81                         |
| Jct 19 - south  | south at Elm Grove/Cherrywood Gardens                         | 48       | 87                         |
| Jct 1A - north  | north at Northney Junction                                    | 307      | 186                        |
| Jct 1A - south  | south at Northney Junction                                    | 106      | -                          |
| Jct 1A - Northney Rd                                  | Northney Rd at Northney Junction                              | 92       | 53                         |
| Jct 2A - south  | south at A3023/West Lane                                      | 5        | 70                         |
| Jct 2A - north  | north at A3023/West Lane                                      | 131      | 46                         |
| Jct 2A - West Ln                                      | West Ln at A3023/West Lane                                    | 14       | 19                         |
| Jct 3A - tech park                                    | tech park at Tech Park/Woodbury Road                          | 98       | 97                         |
| Jct 3A - north  | north at Tech Park/Woodbury Road                              | 66       | 22                         |
| Jct 3A - south  | south at Tech Park/Woodbury Road                              | 17       | 18                         |
| Jct 4A - south  | south at A3023/ Yew Tree Road                                 | 96       | 121                        |
| Jct 4A - north  | north at A3023/ Yew Tree Road                                 | 50<br>14 | 9                          |
| Jct 4A - Yew Tree                                     | Yew Tree at A3023/ Yew Tree Road                              | 14<br>12 | 9<br>10                    |
|   |   |          |                            |
| Jct 5A - Copse Ln                                     | Copse Ln at A3023/Copse Lane                                  | 8        | 15                         |
| Jct 5A - south  | south at A3023/Copse Lane                                     | 30       | 47                         |
| Jct 5A - north  | north at A3023/Copse Lane                                     | 80       | 109                        |
| Jct 6A - Church Rd                                    | Church Rd at Mill Rythe Roundabout                            | 43       | 45                         |
| Jct 6A - Manor Rd                                     | Manor Rd at Mill Rythe Roundabout                             | 53       | 73                         |
| Jct 6A - Havant Rd                                    | Havant Rd at Mill Rythe Roundabout                            | 76       | 78                         |

| Hayling Island Microsimulation Modelling |                  |       |
|--|------------------|-------|
| Mitigation Testing Report                | GB01T19D69_MIT_2 |       |
|  | 05/14/2040       | Page  |
| Testing Report                           | 05/11/2019       | 36/41 |

#### Table 22. Combination AM M1a Average Max Queue Lengths (m)

|                                      | AM Period   |     |                         |
|--------------------------------------|---|-----|-------------------------|
|                                      | Movement  | M1a | M1a+ West+Fold+Langston |
| Jct 1 - B2199 Petersfield Road       | B2199 Petersfield Road at Park Road North Roundabout          | 177 | 177                     |
| Jct 1 - Elmleigh Road                | Elmleigh Road at Park Road North Roundabout                   | 62  | 72                      |
| lct 1 - Park Road North              | Park Road North at Park Road North Roundabout                 | 73  | 67                      |
| ct 1 - New Road                      | New Road at Park Road North Roundabout                        | 158 | 158                     |
| ct 2 - B2149 Park Road (North)       | B2149 Park Road (North) at Park Road North/Elm Lane           | 134 | 132                     |
| ct 2 - Elm Lane                      | Elm Lane at Park Road North/Elm Lane                          | 217 | 217                     |
| ct 2 - B2149 Park Road (South)       | B2149 Park Road (South) at Park Road North/Elm Lane           | 165 | 178                     |
| ct 2 - Park Way                      | Park Way at Park Road North/Elm Lane                          | 134 | 135                     |
| ct 3 - B2149 Park Road South (North) | B2149 Park Road South (North) at Park Road South/ Solent Road | 115 | 118                     |
| ct 3 - B2149 Park Road South (South) | B2149 Park Road South (South) at Park Road South/ Solent Road | 170 | 183                     |
| ct 3 - Solent                        | Solent at Park Road South/ Solent Road                        | 145 | 162                     |
| tt 4 - B2149 Park Road South         | B2149 Park Road South at Havant Bypass                        | 98  | 109                     |
| tt 4 - A27 Havant Bypass (East)      | A27 Havant Bypass (East) at Havant Bypass                     | 79  | 84                      |
| t 4 - A3023 Langstone Road           | A3023 Langstone Road at Havant Bypass                         | 66  | 69                      |
| t 4 - A27 Havant Bypass (West)       | A27 Havant Bypass (West) at Havant Bypass                     | 115 | 86                      |
| t 5 - Sea Grove Avenue (North)       | Sea Grove Avenue (North) at Sea Grove Avenue/Selsmore Road    | 5   | 6                       |
| t 5 - Selsmore Road                  | Selsmore Road at Sea Grove Avenue/Selsmore Road               | 59  | 68                      |
| t 5 - Sea Grove Avenue (South)       | Sea Grove Avenue (South) at Sea Grove Avenue/Selsmore Road    | 6   | 3                       |
| t 7 - Newton Ln                      | Newton Ln at Manor Road/Newton Lane                           | 10  | 13                      |
| t 7 - north                          | north at Manor Road/Newton Lane                               | 7   | 7                       |
| t 7 - south                          | south at Manor Road/Newton Lane                               | 49  | 58                      |
| t 13 - beachlands west               | beachlands west at Beechlands Roundabout                      | 8   | 6                       |
| t 13 - beachlands south              | beachlands south at Beechlands Roundabout                     | 2   | 3                       |
| t 13 - beachlands east               | beachlands east at Beechlands Roundabout                      | 5   | 7                       |
| t 13 - beachlands north              | beachlands north at Beechlands Roundabout                     | 2   | 4                       |
| t 15 - north                         | north at Manor Road/St Mary's Road                            | 2   | 7                       |
| t 15 - south                         | south at Manor Road/St Mary's Road                            | - 6 | 6                       |
|                                      |   | 7   | 6                       |
| t 15 - St Marys                      | St Marys at Manor Road/St Mary's Road                         | 35  | 42                      |
| t 16 - north<br>t 16 - Station       | north at Manor Road/Station Road                              | 25  | 19                      |
|                                      | Station at Manor Road/Station Road                            | -   | 19                      |
| t 16 - south                         | south at Manor Road/Station Road                              |     | -                       |
| t 18 - Tournerbury                   | Tournerbury at Church Road/St Mary's Road                     | 6   | 8                       |
| t 18 - north                         | north at Church Road/St Mary's Road                           | 34  | 18                      |
| t 18 - St Marys                      | St Marys at Church Road/St Mary's Road                        | 17  | 16                      |
| t 18 - south                         | south at Church Road/St Mary's Road                           | 1   | 2                       |
| 19 - Cherrywood                      | Cherrywood at Elm Grove/Cherrywood Gardens                    | 15  | 11                      |
| t 19 - north                         | north at Elm Grove/Cherrywood Gardens                         | 49  | 41                      |
| t 19 - south                         | south at Elm Grove/Cherrywood Gardens                         | 107 | 104                     |
| 1A - north                           | north at Northney Junction                                    | 103 | 2                       |
| : 1A - south                         | south at Northney Junction                                    | 268 | 254                     |
| t 1A - Northney Rd                   | Northney Rd at Northney Junction                              | 162 | 115                     |
| t 2A - south                         | south at A3023/West Lane                                      | 30  | 151                     |
| t 2A - north                         | north at A3023/West Lane                                      | 141 | 29                      |
| t 2A - West Ln                       | West Ln at A3023/West Lane                                    | 81  | 51                      |
| t 3A - tech park                     | tech park at Tech Park/Woodbury Road                          | 21  | 30                      |
| t 3A - north                         | north at Tech Park/Woodbury Road                              | 72  | 99                      |
| t 3A - south                         | south at Tech Park/Woodbury Road                              | 6   | 5                       |
| : 4A - south                         | south at A3023/ Yew Tree Road                                 | 124 | 73                      |
| : 4A - north                         | north at A3023/ Yew Tree Road                                 | -   | -                       |
| t 4A - Yew Tree                      | Yew Tree at A3023/ Yew Tree Road                              | 4   | 7                       |
| t 5A - Copse Ln                      | Copse Ln at A3023/Copse Lane                                  | 7   | 13                      |
| t 5A - south                         | south at A3023/Copse Lane                                     | 52  | 57                      |
| t 5A - north                         | north at A3023/Copse Lane                                     | 3   | 9                       |
| t 6A - Church Rd                     | Church Rd at Mill Rythe Roundabout                            | 92  | 96                      |
| t 6A - Manor Rd                      | Manor Rd at Mill Rythe Roundabout                             | 228 | 247                     |
| ct 6A - Havant Rd                    | Havant Rd at Mill Rythe Roundabout                            | 29  | 22                      |

| Hayling Island Microsimulation Modelling |                  |       |
|--|------------------|-------|
| Mitigation Testing Report                | GB01T19D69_MIT_2 |       |
|  | 05/44/2040       | Page  |
| Testing Report                           | 05/11/2019       | 37/41 |

#### Table 23. Combination IP M1a Average Max Queue Lengths (m)

|                                       | IP Period  |     |                          |
|---------------------------------------|--|-----|--------------------------|
|                                       | Movement   | M1a | M1a+ West+Fold+Langstone |
| Jct 1 - B2199 Petersfield Road        | B2199 Petersfield Road at Park Road North Roundabout           | 175 | 175                      |
| Jct 1 - Elmleigh Road                 | Elmleigh Road at Park Road North Roundabout                    | 187 | 188                      |
| Jct 1 - Park Road North               | Park Road North at Park Road North Roundabout                  | 82  | 77                       |
| Jct 1 - New Road                      | New Road at Park Road North Roundabout                         | 134 | 137                      |
| Jct 2 - B2149 Park Road (North)       | B2149 Park Road (North) at Park Road North/Elm Lane            | 200 | 199                      |
| Jct 2 - Elm Lane                      | Elm Lane at Park Road North/Elm Lane                           | 216 | 216                      |
| Jct 2 - B2149 Park Road (South)       | B2149 Park Road (South) at Park Road North/Elm Lane            | 177 | 175                      |
| Jct 2 - Park Way                      | Park Way at Park Road North/Elm Lane                           | 144 | 143                      |
| Jct 3 - B2149 Park Road South (North) | B2149 Park Road South (North) at Park Road South/ Solent Road  | 116 | 118                      |
| Jct 3 - B2149 Park Road South (South) | B2149 Park Road South (South) at Park Road South/ Solent Road  | 142 | 145                      |
| Jct 3 - Solent                        | Solent at Park Road South/ Solent Road                         | 210 | 210                      |
| Jct 4 - B2149 Park Road South         | B2149 Park Road South at Havant Bypass                         | 119 | 121                      |
| Jct 4 - A27 Havant Bypass (East)      | A27 Havant Bypass (East) at Havant Bypass                      | 81  | 79                       |
|                                       | A3023 Langstone Road at Havant Bypass                          | 107 | 104                      |
| Jct 4 - A3023 Langstone Road          |  | 107 | 104                      |
| Jct 4 - A27 Havant Bypass (West)      | A27 Havant Bypass (West) at Havant Bypass                      |     |                          |
| Jct 5 - Sea Grove Avenue (North)      | Sea Grove Avenue (North) at Sea Grove Avenue/Selsmore Road     | 5   | 6                        |
| Jct 5 - Selsmore Road                 | Selsmore Road at Sea Grove Avenue/Selsmore Road                | 48  | 53                       |
| Jct 5 - Sea Grove Avenue (South)      | Sea Grove Avenue (South) at Sea Grove Avenue/Selsmore Road     | 10  | 7                        |
| Jct 7 - Newton Ln                     | Newton Ln at Manor Road/Newton Lane                            | 16  | 17                       |
| Jct 7 - north                         | north at Manor Road/Newton Lane                                | 7   | 7                        |
| Jct 7 - south                         | south at Manor Road/Newton Lane                                | 56  | 68                       |
| Jct 13 - beachlands west              | beachlands west at Beechlands Roundabout                       | 14  | 16                       |
| Jct 13 - beachlands south             | beachlands south at Beechlands Roundabout                      | 7   | 12                       |
| Jct 13 - beachlands east              | beachlands east at Beechlands Roundabout                       | 10  | 6                        |
| Jct 13 - beachlands north             | beachlands north at Beechlands Roundabout                      | 6   | 5                        |
| Jct 15 - north                        | north at Manor Road/St Mary's Road                             | 12  | 6                        |
| Jct 15 - south                        | south at Manor Road/St Mary's Road                             | 5   | 6                        |
| Jct 15 - St Marys                     | St Marys at Manor Road/St Mary's Road                          | 15  | 11                       |
| Jct 16 - north                        | north at Manor Road/Station Road                               | 84  | 89                       |
| Jct 16 - Station                      | Station at Manor Road/Station Road                             | 31  | 42                       |
| Jct 16 - south                        | south at Manor Road/Station Road                               | 3   | 6                        |
| Jct 18 - Tournerbury                  | Tournerbury at Church Road/St Mary's Road                      | 13  | 11                       |
| Jct 18 - north                        | north at Church Road/St Mary's Road                            | 28  | 36                       |
| Jct 18 - St Marys                     | St Marys at Church Road/St Mary's Road                         | 10  | 15                       |
| Jct 18 - south                        | south at Church Road/St Mary's Road                            | 3   | 3                        |
| Jct 19 - Cherrywood                   | Cherrywood at Elm Grove/Cherrywood Gardens                     | 13  | 13                       |
| Jct 19 - north                        | north at Elm Grove/Cherrywood Gardens                          | 89  | 73                       |
| Jct 19 - south                        | south at Elm Grove/Cherrywood Gardens                          | 107 | 101                      |
| Jct 1A - north                        | north at Northney Junction                                     | 107 | 2                        |
|                                       | •  | 123 | Z                        |
| Jct 1A - south                        | south at Northney Junction<br>Northney Rd at Northney Junction | 31  | -                        |
| Jct 1A - Northney Rd                  |  |     | 10                       |
| Jct 2A - south                        | south at A3023/West Lane                                       | 5   | 79                       |
| Jct 2A - north                        | north at A3023/West Lane                                       | 116 | 30                       |
| Jct 2A - West Ln                      | West Ln at A3023/West Lane                                     | 22  | 24                       |
| Jct 3A - tech park                    | tech park at Tech Park/Woodbury Road                           | 34  | 34                       |
| Jct 3A - north                        | north at Tech Park/Woodbury Road                               | 32  | 14                       |
| Jct 3A - south                        | south at Tech Park/Woodbury Road                               | 6   | 5                        |
| Jct 4A - south                        | south at A3023/ Yew Tree Road                                  | 81  | 99                       |
| Jct 4A - north                        | north at A3023/ Yew Tree Road                                  | -   | -                        |
| Jct 4A - Yew Tree                     | Yew Tree at A3023/ Yew Tree Road                               | 10  | 8                        |
| Jct 5A - Copse Ln                     | Copse Ln at A3023/Copse Lane                                   | 10  | 12                       |
| Jct 5A - south                        | south at A3023/Copse Lane                                      | 35  | 70                       |
| Jct 5A - north                        | north at A3023/Copse Lane                                      | 9   | 17                       |
| Jct 6A - Church Rd                    | Church Rd at Mill Rythe Roundabout                             | 52  | 60                       |
| Jct 6A - Manor Rd                     | Manor Rd at Mill Rythe Roundabout                              | 92  | 108                      |
| Jct 6A - Havant Rd                    | Havant Rd at Mill Rythe Roundabout                             | 55  | 47                       |

| Hayling Island Microsimulation Modelling |                  |       |
|--|------------------|-------|
| Mitigation Testing Report                | GB01T19D69_MIT_2 |       |
|  | /                | Page  |
| Testing Report                           | 05/11/2019       | 38/41 |

#### Table 24. Combination PM M1a Average Max Queue Lengths (m)

|                                      | PM Period   |     |                         |
|--------------------------------------|---|-----|-------------------------|
|                                      | Movement  | M1a | M1a+ West+Fold+Langston |
| Jct 1 - B2199 Petersfield Road       | B2199 Petersfield Road at Park Road North Roundabout          | 149 | 156                     |
| Jct 1 - Elmleigh Road                | Elmleigh Road at Park Road North Roundabout                   | 188 | 187                     |
| Jct 1 - Park Road North              | Park Road North at Park Road North Roundabout                 | 178 | 176                     |
| Jct 1 - New Road                     | New Road at Park Road North Roundabout                        | 143 | 143                     |
| Jct 2 - B2149 Park Road (North)      | B2149 Park Road (North) at Park Road North/Elm Lane           | 141 | 148                     |
| lct 2 - Elm Lane                     | Elm Lane at Park Road North/Elm Lane                          | 208 | 208                     |
| ct 2 - B2149 Park Road (South)       | B2149 Park Road (South) at Park Road North/Elm Lane           | 202 | 206                     |
| ct 2 - Park Way                      | Park Way at Park Road North/Elm Lane                          | 144 | 145                     |
| ct 3 - B2149 Park Road South (North) | B2149 Park Road South (North) at Park Road South/ Solent Road | 96  | 96                      |
| ct 3 - B2149 Park Road South (South) | B2149 Park Road South (South) at Park Road South/ Solent Road | 90  | 97                      |
| ct 3 - Solent                        | Solent at Park Road South/ Solent Road                        | 208 | 207                     |
| ct 4 - B2149 Park Road South         | B2149 Park Road South at Havant Bypass                        | 156 | 154                     |
| ct 4 - A27 Havant Bypass (East)      | A27 Havant Bypass (East) at Havant Bypass                     | 132 | 137                     |
| ct 4 - A3023 Langstone Road          | A3023 Langstone Road at Havant Bypass                         | 122 | 121                     |
| ct 4 - A27 Havant Bypass (West)      | A27 Havant Bypass (West) at Havant Bypass                     | 95  | 97                      |
| t 5 - Sea Grove Avenue (North)       | Sea Grove Avenue (North) at Sea Grove Avenue/Selsmore Road    | 5   | 5                       |
| t 5 - Selsmore Road                  | Selsmore Road at Sea Grove Avenue/Selsmore Road               | 38  | 48                      |
| t 5 - Sea Grove Avenue (South)       | Sea Grove Avenue (South) at Sea Grove Avenue/Selsmore Road    |     | 48<br>9                 |
|                                      |   |     |                         |
| t 7 - Newton Ln                      | Newton Ln at Manor Road/Newton Lane                           | 11  | 12                      |
| t 7 - north                          | north at Manor Road/Newton Lane                               | 3   | 7                       |
| t7-south                             | south at Manor Road/Newton Lane                               | 34  | 32                      |
| t 13 - beachlands west               | beachlands west at Beechlands Roundabout                      | 6   | 8                       |
| t 13 - beachlands south              | beachlands south at Beechlands Roundabout                     | 6   | 4                       |
| t 13 - beachlands east               | beachlands east at Beechlands Roundabout                      | 7   | 6                       |
| t 13 - beachlands north              | beachlands north at Beechlands Roundabout                     | 4   | 4                       |
| t 15 - north                         | north at Manor Road/St Mary's Road                            | 8   | 4                       |
| t 15 - south                         | south at Manor Road/St Mary's Road                            | 2   | 3                       |
| t 15 - St Marys                      | St Marys at Manor Road/St Mary's Road                         | 8   | 5                       |
| t 16 - north                         | north at Manor Road/Station Road                              | 66  | 63                      |
| t 16 - Station                       | Station at Manor Road/Station Road                            | 19  | 18                      |
| t 16 - south                         | south at Manor Road/Station Road                              | -   | -                       |
| t 18 - Tournerbury                   | Tournerbury at Church Road/St Mary's Road                     | 12  | 18                      |
| t 18 - north                         | north at Church Road/St Mary's Road                           | 30  | 32                      |
| t 18 - St Marys                      | St Marys at Church Road/St Mary's Road                        | 9   | 8                       |
| t 18 - south                         | south at Church Road/St Mary's Road                           | 3   | 7                       |
| t 19 - Cherrywood                    | Cherrywood at Elm Grove/Cherrywood Gardens                    | 15  | 14                      |
| t 19 - north                         | north at Elm Grove/Cherrywood Gardens                         | 84  | 84                      |
| t 19 - south                         | south at Elm Grove/Cherrywood Gardens                         | 93  | 97                      |
| t 1A - north                         | north at Northney Junction                                    | 140 | 5                       |
| t 1A - south                         | south at Northney Junction                                    | 83  | 1                       |
| t 1A - Northney Rd                   | Northney Rd at Northney Junction                              | 45  | 13                      |
| t 2A - south                         | south at A3023/West Lane                                      | 43  | 70                      |
|                                      | -   |     |                         |
| t 2A - north                         | north at A3023/West Lane                                      | 106 | 44                      |
| t 2A - West Ln                       | West Ln at A3023/West Lane                                    | 11  | 16                      |
| t 3A - tech park                     | tech park at Tech Park/Woodbury Road                          | 84  | 80                      |
| t 3A - north                         | north at Tech Park/Woodbury Road                              | 68  | 15                      |
| t 3A - south                         | south at Tech Park/Woodbury Road                              | 8   | 7                       |
| t 4A - south                         | south at A3023/ Yew Tree Road                                 | 81  | 83                      |
| t 4A - north                         | north at A3023/ Yew Tree Road                                 | 4   | 3                       |
| t 4A - Yew Tree                      | Yew Tree at A3023/ Yew Tree Road                              | 11  | 13                      |
| t 5A - Copse Ln                      | Copse Ln at A3023/Copse Lane                                  | 10  | 8                       |
| t 5A - south                         | south at A3023/Copse Lane                                     | 43  | 43                      |
| t 5A - north                         | north at A3023/Copse Lane                                     | 21  | 37                      |
| t 6A - Church Rd                     | Church Rd at Mill Rythe Roundabout                            | 45  | 44                      |
| t 6A - Manor Rd                      | Manor Rd at Mill Rythe Roundabout                             | 50  | 56                      |
| t 6A - Havant Rd                     | Havant Rd at Mill Rythe Roundabout                            | 61  | 57                      |

| Hayling Island Microsimulation Modelling |                  |       |
|--|------------------|-------|
| Mitigation Testing Report                | GB01T19D69_MIT_2 |       |
|  | 05/144/2040      | Page  |
| Testing Report                           | 05/11/2019       | 39/41 |

| Hayling Island Microsimulation Modelling |                  |       |
|--|------------------|-------|
| Mitigation Testing Report                | GB01T19D69_MIT_2 |       |
| Testing Depost                           | 05/11/2010       | Page  |
| Testing Report                           | 05/11/2019       | 40/41 |

## SYSTRA provides advice on transport, to central, regional and local government, agencies, developers, operators and financiers.

A diverse group of results-oriented people, we are part of a strong team of professionals worldwide. Through client business planning, customer research and strategy development we create solutions that work for real people in the real world.

#### For more information visit www.systra.co.uk

Birmingham – Newhall Street 5th Floor, Lancaster House, Newhall St, Birmingham, B3 1NQ T: +44 (0)121 393 4841

Birmingham – Edmund Gardens 1 Edmund Gardens, 121 Edmund Street, Birmingham B3 2HJ T: +44 (0)121 393 4841

Dublin 2nd Floor, Riverview House, 21-23 City Quay Dublin 2,Ireland T: +353 (0) 1 566 2028

Edinburgh – Thistle Street Prospect House, 5 Thistle Street, Edinburgh EH2 1DF United Kingdom T: +44 (0)131 460 1847

Glasgow – St Vincent St Seventh Floor, 124 St Vincent Street Glasgow G2 5HF United Kingdom T: +44 (0)141 468 4205

Glasgow – West George St 250 West George Street, Glasgow, G2 4QY T: +44 (0)141 468 4205

Leeds 100 Wellington Street, Leeds, LS1 1BA T: +44 (0)113 360 4842

London 3<sup>rd</sup> Floor, 5 Old Bailey, London EC4M 7BA United Kingdom T: +44 (0)20 3855 0079

Manchester – 16<sup>th</sup> Floor, City Tower 16th Floor, City Tower, Piccadilly Plaza Manchester M1 4BT United Kingdom T: +44 (0)161 504 5026

Newcastle Floor B, South Corridor, Milburn House, Dean Street, Newcastle, NE1 1LE United Kingdom T: +44 (0)191 249 3816 **Perth** 13 Rose Terrace, Perth PH1 5HA T: +44 (0)131 460 1847

Reading Soane Point, 6-8 Market Place, Reading, Berkshire, RG1 2EG T: +44 (0)118 206 0220

#### Woking

Dukes Court, Duke Street Woking, Surrey GU21 5BH United Kingdom T: +44 (0)1483 357705

#### Other locations:

France: Bordeaux, Lille, Lyon, Marseille, Paris

Northern Europe: Astana, Copenhagen, Kiev, London, Moscow, Riga, Wroclaw

Southern Europe & Mediterranean: Algiers, Baku, Bucharest, Madrid, Rabat, Rome, Sofia, Tunis

Middle East: Cairo, Dubai, Riyadh

Asia Pacific: Bangkok, Beijing, Brisbane, Delhi, Hanoi, Hong Kong, Manila, Seoul, Shanghai, Singapore, Shenzhen, Taipei

Africa: Abidjan, Douala, Johannesburg, Kinshasa, Libreville, Nairobi

Latin America: Lima, Mexico, Rio de Janeiro, Santiago, São Paulo

North America: Little Falls, Los Angeles, Montreal, New-York, Philadelphia, Washington

